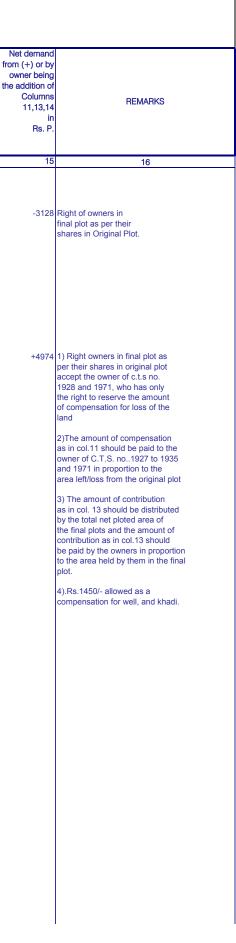

					Origin	nal Plot			REDIOTRID		VALUATION	OTATEME		Contribution(Increment	Contribution	Addition to (+)	Net demand	
					Ungli	VALUE IN	RUPEES				VALUE IN	RUPEES		+) compen	(section 78)	(Section 79) 50	or deduction	from (+) or by	,
Ð	NAME OF OWNER	Tenure	City/R Survey Number	Number	Area in sq.Mtr.	Without reference to value of Structures in Rs. P.	Inclusive of Structures in Rs.P.	Number	Area in sq.Mtr.	Undeve Without reference to value of Structures in Rs. P.	Inclusive of Structures in Rs. P.	Deve Without reference to value of Structures in Rs. P.	eloped Inclusive of Structures in Rs. P.	sation(-) (section 80) Column 9(b) minus Column 6(b)	Column 10(a) minus Column 9(a) in Rs. P.	% of Column 12	from (-) Contribution to be made under other sections in Rs. P.	owner being the addition of Columns 11,13,14 in Rs. P.	REMARKS
	2	3	3(a)	4	5	6(a)	6(b)	7	8	9(a)	9(b)	10(a)	10(b)	11	12	13	14	15	16
0() L E () le 1 N S F F E ()	Collector for Government of Gujarat. (Civil Hospital premises) Lessee :- The Surat Electricity Co. (26.75 sq.mt. of land on iessee for 50 years from 1-3-89 in C.T.S.NO.2008/A New Holdar :- Shri Ranchhoddas T. Popawala Resident of Lions Cancer Detection centre Trust (2000 sq.mt. out of C.T.S.NO.2008)		1/B/28 3/4/B 5/P to 11 + 12 13 to 15 16/P 18/P-19P 20, 21P 22,23 24/P, 25/P 26, 27, 28/P, 29 30/P + Road land (between) R.S.NO. 5,6,7, 12,22&28	1	511124	5877926	5877926 <u>+33714</u> 5911640	1 (C.S.F.N.)	483758	5563217	5563217	6647172.50	6647172.50	-348423	1083955.50	541977.75	-	+193554.75	Civil Hospital (1) Right of owners in Final as per their shares in Original Plot (2) Rig lessors and lesseee shall be as per terms lease deed (3) Rs. 33714=00 allowed for shifting wire fencing and as a compensati compoind wall and structure (4) conside the area used and occupied for the cherita purpose incremental contribution upto the of 25 % is exempted which includes fully exemption in respect of the liones cancer detection centre.
		DD DD DD	C.T.S.NO 1613 to 1738 1978 to 1998 2008																
×2 3 4 5 6 789	Shri Chandulal Motiram Khandwala 2. Shri Nikhilesh Chandulal Khandwala 3. Shri Nainesh Chandulal Khandwala 4. Shri Naresh Chandulal Khandwala 5. Shri Nitin Chandulal Khandwala 6. Shri Ambalal Muljibhai Shah 7. Shri Manoj Ambalal Shah 8. Darshna Gaurang Nanavati 9. Yachna Prakash Shah 10.Sadhna Asit Marfatiya	NEW	24/P 25/P - 1973 1974	2	18353		266118.50 5220 <u>(WTS)</u> 271338.50	7 5 9 54 90 360	3793 788 1495 1850 1573 2054	11426 16445 14800 17303	45516 11426 16445 14800 17303 <u>18486</u> 123976	75860 14578 26910 25900 25168 <u>30810</u> 123976	14578 26910 25900	199226	30344.00 3152.00 10465.00 7866.50 12324.50 -147362.50	1576.00 5232.50 5550.00		-109737.5	 Rights of Collector for state to receive compensation as per prevailling rules mentioned. (I)As per partition decree order no. 20, Dated 27/2/81 under regular application No.943 of 1980 in the court of joint Civil Judge Sr. Surat are of the following final plots are distributed to the following owners with respective areas as under. The amount of compensation as in col.11, should be share
								7	1232 250 250 250 250 1103 3793	Sadhna Asit Ma Chandulal Moti Nikhilesh Chan Nainesh Chandu Nitin Chandulal Yachna P. Sha Sadhna Asit Ma	ram Khandwalı dulal Khandwa lulal Khandwalı Jal Khandwala I Khandwala h	la a							by the Govt. & the owners in proportion to their shares in Original Plot. 4. The amount of contribution as in col.13, should be paid by the above owners in proportion to the area held by them in the Final Plot.
								9	370 375 375	Nikhilesh Chan Nainesh Chanc Naresh Chandu Nitin Chandula	dulal Khandwa lulal Khandwal ulal Khandwala	a							5. Rs.5220/- allowed as a compensation for well, water-tank, trees and other misceilaneous structures.
								54	750 1850		ing Nanavati								
								90		Manoj Ambalal Darshan Gaura									


							F	INAL TO	WN PLANNIN REDISTRIB	G SCHEME	e Rule 21 &	35)		A)				
					Origir	nal Plot					AL PLOT			Contribution(Increment	Contribution	Addition to (+)	
						VALUE IN	RUPEES	-		L la dau		N RUPEES	alamad	+) compen sation(-)	(section 78) Column 10(a)	(Section 79) 50 % of Column	or deduction from (-)	fror
Case No.	NAME OF OWNER	Tenure	City/R Survey Number	Number	Area in sq.Mtr.	Without reference to value of Structures in Rs. P.	Inclusive of Structures in Rs.P.	Number	Area in sq.Mtr.	Without reference to value of Structures in Rs. P.	Inclusive of Structures in Rs. P.	Without reference to value of Structures in Rs. P.	eloped Inclusive of Structures in Rs. P.	(section 80) Column 9(b) minus Column 6(b)	minus Column 9(a)		Contribution to be made under other sections in Rs. P.	the
1	2	3	3(a)	4	5	6(a)	6(b)	7	8	9(a)	9(b)	10(a)	10(b)	11	12	13	14	
										Naresh Chand Nitin Chandula		a						
3	 Abdulrazak Banumiya Shri Kadarmiya Jafarmiyan Shri Idrishminya Azemminya Shri Rasulminya Husainmiya Shri Gulamgora Chhotuminya Shri Gulamhaider Chhotuminya Bilkishbanu Chhotuminya Shri Abdulkhalik Chhotuminya 	С	30/P 170	3	2413.00	33782	33782	2 6	1872	26676	5 26676	34672	34672	-7106	7956	3978	3 -	
4	New Holder :- 1. Partners & Vahivat Kartas of Shiv Corporation firm Shri Ratilal Chhaganlal Anorwalas.	С	30/P+31/P 1784 to 1789 & 1799 to 1806	4	Grand Total 22298 267 446.04	267576	267576 1450 269026	(W)	17125	205500	205500) 342500	342500	-63526	137000	68500) -	
	 Shri Rasulminya Husainminya Shri Abdulkhalif Chhotuminya Shri Gulampora Chhotuminya Shri Gulamhaider Chhotuminya Smt. Bikishbanu Chhotuminya 	С	1790 to 1791 1829 to 1837 1870 to 1873 1906 to 1907 1926 to 1930 1969 1783 1792 1971 1972		89.67 502.46 224.16 112.08 715.40 130.00 357.59 183.60 1915.50 8387.99													
	3. New Holders :- Partner & Vahivatkarta of Kanchan Corporation Firm Shri Navinchandra Ratilal Mehta.	С	1793 to 1798		333.96													
	 Partners of M/s. Parmar Bros. Shri Tulsibhai Mahdhvjibhai Shri Nanjibhai Mandhvjibhai Shri Bhagwanjibhai Mandhvjibhai 	С	1807 to 1814		446.04													
	5. Owners :- Ghanshyam Const. Co.	С	1815 1816 1917		55.66 55.66													
	6. Bai Shantaben Bhagwanji	С	1817 1818		- 111.32													
	7. Shri Jayantibhai Hirjibhai Parmar	с	То 1820		55.66 167.44													
	 Shri Mulchand Hargovandas Shri Ramjibhai Hargovandas Shri Shankarbhai Hargovandas 	С	1821 To 1828		446.04													




							F	INAL TO	WN PLANNI		SURAT NO. e Rule 21 &		-KHATODAR	(A)				
	1		1	1				1	REDISTRIE	BUTION AND	VALUATIO		INT			0 1 1 1		
					Origir		RUPEES			FIN/	AL PLOT VALUE II	N RUPEES		Contribution(+) compen	Increment (section 78)	Contribution (Section 79) 50	Addition to (+) or deduction	fror
										Undev	/eloped		reloped	sation(-)	Column 10(a)	% of Column	from (-)	0
Case No.	NAME OF OWNER	Tenure	City/R Survey Number	Number	Area in sq.Mtr.	Without reference to value of Structures in Rs. P.	Inclusive of Structures in Rs.P.	Number	Area in sq.Mtr.	Without reference to value of Structures in Rs. P.	Inclusive of Structures in Rs. P.	Without reference to value of Structures in Rs. P.	Inclusive of Structures in Rs. P.	(section 80) Column 9(b) minus Column 6(b)	minus Column 9(a) in Rs. P.	12	Contribution to be made under other sections in Rs. P.	r
	2		0(-)			0(-)	0(h)	7		0(=)	0(b)	10(-)	10(5)	44	10	10		
1	 Shri Chaturbhai 	3	3(a)	4	5	6(a)	6(b)	7	8	9(a)	9(b)	10(a)	10(b)	11	12	13	14	-
	Hargovandas 5. Shri Hargovandas																	
	Jordas																	
	6. Smt. Jiviben Shankarlal 7. Smt. Kanuben Madhvlal																	
	8. Shri Dwarkabhai Shivram																	
	9. Shri Dashrathlal Chimanlal	С	1836		55.66													
	10.Shri Shankarlal Bechardas 11. Shri Kantilal Madhvlal	C C	1839 1840		55.66 55.56													
	12. Shri Amrutlal																	
	Shankarlal 13. Shri Jayantilal	С	1841		55.66													
	Dwarkadas	С	1842		55.66													
	14. Shri Prahladbhai	0	10.10		55.00													
	Ramchandradas 15. New holders:-	С	1843		55.66													
	Smt. Shushilaben		10.11															
	Kantilal Mehta 16. New holders:-	С	1844		55.66													
	Shri Champaklal																	
	Bhagwandas Mehta 17. Shri Ishwarbhai Ambaram	C C	1845 1846		56.42 55.66													
	18.Shri Babubhai Ishwarlal	С	1847		55.66													
	19. Shri Manilal Dhanjibhai Shri Nathubhai Shivram	С	1848 to		166.98													
	Shri Kantilal Kishordas		1850															
	Shri Manilal B. Patel Shri Kantilal Kuberdas																	
	Shri Mahendrabhai																	
	Bechardas																	
	Smt. Dahiben Kashiram Shri Ishwarbhai Ambaram																	
	20.New holders:-																	
	Shri Kantilal Kishordas 21.New holders:-	С	1851		55.66													
	Shri Bhagwandas	С	1852		55.66													
	Narandas 22.Shri Champaklal	с	1853		56.42													
	Bhagwandas	Ŭ	1000		50.42													
	Kantilal Bhagwandas 23.New holder:-																	
	President of Harinagar	С	1854		446.04													
	Apartment Co.Op. Ho.		to															
	Society Ltd. Shri Arunkumar Khushaldas		1861& 1882 to		446.04													
			1889															
	24.Holder:- Smt. Kantaben Chandulal	С	1864		55.66													
	25.Owners:-	С	1862		390.38													
	1.Smt.Maniben Narandas 2.Shri Ishwarbhai		1863& 1865to															
	Virchanddas		1869															
	3.Shri Naranbha Virchandas																	
	4.Babubhai																	
	Ganeshbhai 5. Kashibhai Hirdas																	
	6.Shri Parsottambhai																	
	Parbhibhai 7 Shri Damhhai Amharam																	
	7.Shri Rambhai Ambaram 8.Shri Jayantilal																	
	Ambaram																	
	26. 1.Shri Prahladbhai	С	1874		390.38													
	Madhavram	Ŭ	1875		555.50													
	2.Shri Jivrambhai Chelda		1877 to															
	3.Shri Parsottambhai		1881															
	Maganlal 4.Shri Kantilal Jetharam																	
	5.Shri Ambaram																	
	Khemchand 6.Smt.Revaben Narandas																	1



									DEDIGTOID	UTION AND	Rule 21 &		NT					
					Origin	al Plot			REDISTRIB		L PLOT	STATEME	NI	Contribution(Increment	Contribution	Addition to (+)	N
					Oligin		N RUPEES			11.0		N RUPEES		+) compen	(section 78)	(Section 79) 50	or deduction	from
										Undeve	eloped		eloped	sation(-)	Column 10(a) minus Column	% of Column 12	from (-) Contribution to	0\
ase No.	NAME OF OWNER	Tenure	City/R Survey Number	Number	Area in sq.Mtr.	Without reference to value of Structures in Rs. P.	Inclusive of Structures in Rs.P.	Number	Area in sq.Mtr.	Without reference to value of Structures in Rs. P.	Inclusive of Structures in Rs. P.	Without reference to value of Structures in Rs. P.	Inclusive of Structures in Rs. P.	(section 80) Column 9(b) minus Column 6(b)	9(a)	12	be made under other sections in Rs. P.	
1	2	3	3(a)	4	5	6(a)	6(b)	7	8	9(a)	9(b)	10(a)	10(b)	11	12	13	14	<u> </u>
	7.Smt. Hiraben		, í															
	Narottamdas 8. Miraben Prabhubhai																	
	27.New holder:-	С	1876		55.66													
	Smt. Bhartiben Rasiklal	с	1000		440.04													
	28.Owners:- Shri Harinagar Apt.	C	1890 to		446.04													
	Co.Op.Ho.Society Ltd.		1897&															
	Organiser:- 1.Shri Ranchhodbhai		1918to		440.04													
	Vallabhbhai		1925		446.04													
	2. Smt. Laxmiben																	1
	Pursottamdas	~	4000		F0 40													
	29.Smt. Ramaben Bhukhandas Ganjiwala	С	1898		56.42													1
	30.New holder:-																	
	Shri Hasmukhlal	С	1899		55.66													
	Harkishandas 31.New holder:-																	
	Shri Pravinchandra	С	1900		55.66													
	Harkishandas		1001		55.00													
	32.New holder:- Shri Jashvantlal	С	1901		55.66													
	Harkishandas																	
	33.Shri Ranjitlal	С	1902		55.66													
	Harkishandas 34.Smt. Hansaben	С	1903		55.66													
	Jagdishchandra																	
	35.Shri Harkishandas	С	1904		55.66													
	Maganlal 36.Shri Jayantilal Maganlal	С	1905		55.66													
	37.Shri Dhansukhlal	C	1908		55.66													
	Jakishandas Rana	с	1000		50.40													
	38.Shri Dahyabhai Jagjivandas Rana	C	1909		56.42													
	39.Shri Umedlal jamnadas	С	1910		55.66													
	Reshamwala 40.Smt. Paliben Jamnadas	с	1911		55.66													
	40.5ml. Paliben Jannadas 41.	C	1911		55.00													
	1.Shri Jamnadas P. Pranjivandas 2.Shri Umedbhai Jamnadas 42.	С	1912		55.66													
	1.Shri Manchharam	С	1913		55.66													
	Lallubhai Bhagat																	
	2.Shri Vashantlal Manchharam Bhagat	С	1914	-	55.66 111.32													
	43. 1.Smt.Chandiben Kalyandas 2.Smt. Vijyaben Ishwarlal	с	1915		55.66													
	44. 1.Smt. Maniben Mangubhai Rana	С	1916		55.66													
	45. 1.Shri Hasmukhlal Bhaichand 2.Shri Dabyabbai	С	1917		56.42													
	2.Shri Dahyabhai Bhaichand																	1
	46.New Holdar :-	с	1931		161.05													1
	Smt. Urmilaben Hasmukhlal Gandhi	С	1932	-	161.05 323.9													1
					323.9													
	47.New Holdar :-	С	1933		161.65													
	Smt. Hansha Harsadrai Patel	С	1944		161.95 322.90													
	40 Now Holdon		1005															
	48.New Holdar :- Shri Dahyabhai Narottamdas Solanki	С	1935 To 1937		463.59													



							F	INAL TO	WN PLANNIN		e Rule 21 &	35)		A)				
					Origin	al Plot					AL PLOT			Contribution(Increment	Contribution	Addition to (+)	
						VALUE IN	NRUPEES					N RUPEES		+) compen sation(-)		(Section 79) 50 % of Column	or deduction from (-)	from
Case No.	NAME OF OWNER	Tenure	City/R Survey Number	Number	Area in sq.Mtr.	Without reference to value of Structures in Rs. P.	Inclusive of Structures in Rs.P.	Number	Area in sq.Mtr.	Undev Without reference to value of Structures in Rs. P.	lnclusive of Structures in Rs. P.	Without reference to value of Structures in Rs. P.	Inclusive of Structures in Rs. P.		minus Column 9(a)	12	Contribution to be made under other sections in Rs. P.	the a
1	2	3	3(a)	4	5	6(a)	6(b)	7	8	9(a)	9(b)	10(a)	10(b)	11	12	13	14	
	1.Shri Chandubhai	C	1938		55.66	- (-)	- (-7			- (-7								
	Bhagwandas 2.Shri Dhanjibhai Bhagwandas	С	1939		55.66 111.32													
	50. 1.Smt. Ramilaben Dhansukhlal 2.Shri Dhansukhlal Nagindas Aanjirwala	с	1940		55.66													
	51.Smt. Tilotama Vinayak	с	1941		55.66													
	Dave 52.Shri Paras Co.Op.Hous.	с	1942		613.02													
	52.Snri Paras Co.Op.Hous. Society Ltd. President:- Shri Dineschandra Natvarlal		1942 to 1952		o13.02													
	53.Smt. Maniben D/o. Parbhubhai Kalidas	C C	1953to 1954		112.08													
	54. 1.Shri Nagardas Zaverdas 2.Shri Babubhai Nagardas 3.Shri Jashvantlal Nagardas 4.Shri Navinchandra Nagardas	C C C	1955 to 1957		166.98													
	55.Shri Kiritkumaar Mansukhlal Smt.Santaben Mansukhlal	С	1958		55.66													
	56. 1.Jayprakash Mansukhlal 2.Smt.Santaben Mansukhlal	С	1959		55.66													
	57. 1.Shri Chandravadan Mansukhlal 2.Smt.Santaben Mansukhlal	С	1960		55.66													
	58.Smt. Savitaben Sankarlal Dalal	с	1961		55.66													
	59.Bai Kailashben Thakorlal Dalal	С	1962		55.66													
	60.Bai Hansaben Arvindlal Master	С	1963		55.66													
	61.Smt. Kamlaben Thakorlal Modi	С	1964		55.66													
	62.Smt. Lilavatiben Ramanlal Bhelwala	С	1965		55.66													
	63.Smt. Minaxiben Hasmukhlal Biskitwala	С	1966		55.66													
	64.Shri Kishorchandra Mohanlal Bhagat	C C	1967 1968		55.66 55.66 111.32													
	1.Shri MahmedYakub Kadarminya 2.Smt.Nurbibi Kadarminya 3.Shri Abdulkhalik	Ag	30/P 31/P 32/A/2	5		260652		10 (T)	17861	187540.50	187540.50	299171.75	299171.75	-73346.5	111631.25	55815.63	5 -	-
	Chotuminya 4.Shri Gulamhaider Chotuminya	Ag	1781 1782		7302.97 17520.69 24823.66													



			1		Origin	al Plot		1	REDISTRIB	UTION AND	Rule 21 & VALUATIOI		NT	Contribution(Increment	Contribution	Addition to (+)	Net demand	
					Ongin		N RUPEES			LIN'		N RUPEES		+) compen	(section 78)	(Section 79) 50	or deduction	from (+) or by	'
Case No.	NAME OF OWNER	Tenure	City/R Survey Number	Number	Area in sq.Mtr.	Without reference to value of Structures in Rs. P.	Inclusive of Structures in Rs.P.	Number	Area in sq.Mtr.	Undew Without reference to value of Structures in Rs. P.	eloped Inclusive of Structures in Rs. P.	Dev Without reference to value of Structures in Rs. P.	eloped Inclusive of Structures in Rs. P.	sation(-) (section 80) Column 9(b) minus Column 6(b)	Column 10(a) minus Column 9(a) in Rs. P.	% of Column 12	from (-) Contribution to be made under other sections in Rs. P.	owner being the addition of Columns 11,13,14 in Rs. P.	
1	2	3	3(a)	4	5	6(a)	6(b)	7	8	9(a)	9(b)	10(a)	10(b)	11	12	13	14	15	
	5.Gulamgora Chotuminya 6.Shri Allarkhi Chotuminya 7.Smt. Johrabibi Kaderminya 8.Smt.Sugrabibi Kademinya Yogikrupa Co.Op.Housing Society Ltd.				i.e. 2482					/									2.The a contrib be paid colm.N society 3.Rs.2 as a co
-	1). 1. Shri Ramesh Umedram 2. Shri Nandkishor Dhansukhlal as a Guardian minor Kirit Umedram		32/B (32/A+34 +35/1) Hissa	6	Grand Total 36238	434856	434856 1090(T) - 435946) 14	21678 5324 - 27002	47916 -	47916 -	81191 -	81191	-127894	157923.5	78961.75	; _	-48932.25	1.Right plot as in origii
	3. Shri Chandravadan Tulsidas 4. Shri Rajan Tulsidas 5. Shri Jamiyatram Nagindas 6. Shri Champaklal	Ag	1+3 - 1743		15128.56														2.Right and les per terr 3. Own
	7. Shri Ranchhoddas 8. Shri Amrutlal Uttamram 9. Shri Vajeram Thakordas																		increm propriti the in f
	2-Shri Nandkishor Dhansukhlal	Ag Ag	1744 1745		880.15 877.80 1757.95														4. Rs.′
	3-Shri Chandravadan Tulsidas	Ag	1746		876.87														
	4-Shri Rajan Tulsidas	Ag	1747		875.75														
	5-Shri Ramesh Umedram	Ag	1748		881.06														
	6-Shri Ramesh Umedram as a guardian of minor Kirit Umedram	Ag	1749		881.63														
	7-Shri Vajeram Thakordas	Ag C	1750 1752		4870.51 367.38 5237.89														
	8-Shri Amratlal Uttamram	С	1753 To 1758		5228.31														
	9) 1.Shri Jamiyatram Nagindas 2.Shri Champaklal Nagindas 3.Shri Ranchhoddas Nagindas (O.R.)	С	1759 to 1780		5380.09														
	The Surat Electricity Co. Ltd.Surat. 3 sq.mts.of land out of C.T.S. 1780 on lease for 3 years from 1965. (Renewed time to time)																		
7 & 8	i. Shri Parbhubhai ii. Shri Ranchhoddas Dahyabhai iii. Shri Naranbhai Dahyabhai	New	33\P 1751	7&8	102	1224	1224	37	135	1215	1215	2058.75	2058.75	-9	843.75	421.88	3 -	+412.88	final pl shares
	iv. Shri Bhagubhai Dahyabhai v. Shri Maganbhai Dahyabhai vi. Shri Jahiadit Hamirudin Agriculture Tenent :- Shi Bhagubhai Bahyabhai &																		ii. Righ for Sta receive as per rules m
	Shri Bhagubhai Dahyabhai & etc.																		iii. The right of tenents the lan


Net demand om (+) or by owner being e addition of Columns 11,13,14 in Rs. P.	REMARKS
15	16
-48932.25	 2.The amount of contribution should be paid as shown in the colm.No. 13 by the society 3.Rs.235/- allowed as a compensation for trees 1.Right of owners in final plot as per their shares in original plot 2.Right of lesser and lessee shall be as per terms of lesse deed. 3. Owners should pay incremental contribution in proprition to the area held by the in final plot.
	4. Rs.1090/- allowed for compantation for trees.
+412.88	i. Rights of onwers in final plot as per their
	final plot as per their shares in original plot. ii. Rights of collector for State Govt. to receive compensation as per prevailling rules maintained. iii. The onwership right of the agriculturist tenents vis-a-vis of the land lord shall as per the decission under the Tenency &

							F	INAL TO	WN PLANNIN	G SCHEME	RM - F SURAT NO. 9 Rule 21 & 3		-KHATODAR	XA)				
	1	-	1		Origin	al Plot			REDISTRIB	UTION AND			NT	Contribution	Inorement	Contribution	Addition to (+)	Net domand
					Ungin		N RUPEES			FINA		N RUPEES		Contribution(+) compen		Contribution (Section 79) 50	or deduction	Net demand from (+) or by
Case No.	NAME OF OWNER	Tenure	City/R Survey Number	, Number	Area in sq.Mtr.	Without reference to value of Structures in Rs. P.	Inclusive of Structures in Rs.P.	Number	Area in sq.Mtr.	Undev Without reference to value of Structures in Rs. P.	Inclusive of Structures in Rs. P.	Devi Without reference to value of Structures in Rs. P.	eloped Inclusive of Structures in Rs. P.	sation(-) (section 80) Column 9(b) minus Column 6(b)	Column 10(a) minus Column 9(a) in Rs. P.		from (-) Contribution to be made under other sections in Rs. P.	owner being the addition of Columns REMARKS 11,13,14 in Rs. P.
1	2	3	3(a)	4	5	6(a)	6(b)	7	8	9(a)	9(b)	10(a)	10(b)	11	12	13	14	15 16
9	1. Shri Mohanlal Lallubhai 2. Shri Arvindlal Jamnadas 3. Shri Bhagwandas Chhaganlal	С	35/2 + 36/P 1742	9	5875	61687.50	61687.50	17	4630	39355	39355	68292.5	68292.5	5 -22332.5	28937.5	14468.75	-	-7863.75 i. Rights of onwers in final plot as per their shares in original plot
																		ii. Onwership decided as recorded in property registers card however correct ownership should be entered on the basis of decission taken by the appropriate authority revenue department Gujarat State.
10	 Shri Chhotalal Ranchhoddas Shri Dalsukhram Chhotalal Shri Tulsidas Chhotalal Shri Dhansukhlal Chhotalal 	С	35/2 + 36/P 1741	10	6005	63052.50	63052.50) 22 13	1705 3119 4824		17050 28071 45121	27706.25 50683.75 78390		5	33269	16634.5	-	-1297 i. Rights of owners in final plot as per their shares in original plot
																		ii. Ownershp decided as recorded in property Register Cards. However correct ownership should be entered on the basis of decission taken by the Appropriate Authority-Revenue Department Gujarat State.
	 Shri Mohmed Yakub Kadarminya Smt.Nurbibi Abdulkhalik Shri Abdulkhalik Chhotuminya Shri Gulamgora Chhotuminya Shri Gulamhaider Chhotuminya 	Ag Ag Ag	37+38 1739 1740 1069	11/A 11/B	800.96 11118.94 13058.56 24978.46 I.e. 24978.00	7209 100071 104472 211752	2	15 16 62	7327 10508 1724 19557	65943 84048 16378 166369	166369	130054.25 160216.50 29739 320009.75		5 -45383	153640.75	76820.38	; <u>-</u>	Rights of owners in final plot as per their shares in original plot +31437.38
	6. Shri Allarakhi Chhotuminya 7. Smt.Johrabibi Kadarminya 8. Smt. Sugarubibi Kadarminya																	
11/2	Government : Collector of Surat for Gujarat Govt.	D D	1068 1070	11/C + 11/D	632.41 945.03 1577.44 i.e. 1577.0	11039 0	11039	26	1176	8820	8820	17346	17346	3 -2219	8526	4263	-	+2044
12	1. Smt.Pushpaben D/o Shri Bhimbhai Parbhubhai Protected Tenant:- Shri Jeram Gopal	Ag	39 859	12	6066	50044.50	50044.50) 19	4509	39453.75	39453.75	67635	67635	-10590.75	28182.25	14090.63	-	+3499.87 The ownership rights of the agriculturist tenants vis-a-vis of the land lord shall be as per the decissions under the Tenancy and agricultural lands act.
13	(Shri Abdulrazak Banuminya) Jantanagar Tenaments Co. Op.Housing Society Ltd.	Ag	35/2 +36/P 857	13	9212	82908	82908	8 18	6950	59075	59075	102512.50	102512.50) -23833	43437.50	21718.75	-	-2114.25
	Rupalee Co.Op.Housing Society Ltd.	С	187/A 187/B 837 to 856	14	3490.52 i.e. 3491.0	38401 0	38401 1171.50 39572.50		3354	38571	38571	52825.50	52825.50) -1001.5	14254.5	7127.25	-	+6125.75 Rs.1171.50 allowed for shifting wire fencing and as a compensation for a tree.
15	Shri Dinkarrai Khandubhai Desai	Ag	40,41/1 to 41/5															

						FI	NAL TO		(See	SURAT NO.	5)		u ny					
				Origina				REDISTRIBU		VALUATION L PLOT	STATEMEN	NT	Contribution(Increment	Contribution	Addition to (+)	Net demand	
				-	VALUE IN	RUPEES		-	Undeve		RUPEES	loped	+) compen sation(-)	(section 78) Column 10(a)	(Section 79) 50 % of Column	or deduction from (-)	from (+) or by owner being	
Case NAME OF OWNER	Tenure	City/R Survey Number	Number	Area in sq.Mtr.	Without reference to value of Structures in Rs. P.	Inclusive of Structures in Rs.P.	Number	Area in sq.Mtr.	Without reference to value of Structures in Rs. P.	Inclusive of Structures in Rs. P.	Without	Inclusive of Structures in Rs. P.	(section 80) Column 9(b) minus Column 6(b)	minus Column 9(a) in Rs. P.	12	Contribution to be made under other sections in Rs. P.	the addition of Columns 11,13,14 in Rs. P.	REMARKS
1 2	3	3(a)	4	5	6(a)	6(b)	7	8	9(a)	9(b)	10(a)	10(b)	11	12	13	14	15	16
	Ag	858 836	15 i.	16596.78 1066.06 17662.84 e. 17663.00	176630	176630 +10860(T) 187490	32 21	11392 2163 13555	113920.00 24874.50 138794.50	138794.50	207904.00 35148.75 243052.75	243052.75	-48695.50	104258.25	52129.12			Rs.10860/- allowed as a compensation for trees.
16 New Holder :- Trustee of Dawat Property Trust His Holiness Dr.Saiyadna Mohmed Burhanuddin Saheb	С	42/A 835	16	1995	23940	23940 435 24375	33 (TK)	1564	18768	18768	26197	26197	7 -5607	7429	3714.5	-		Rs. 435/- allowed as a compensation of trees and a Kundi
17 Shri Natvarlal Jamiyatram Shri Madanlal Jamiyatram Shri Champaklal Jamiyatram Shri Chandrakant Jamiyatram	C C	42,42/B 833 834	17 i.	2720.22 2659.12 5379.34 e. 5379.00	61858.50	61858.50 4800 66748.50	34 (T)	4160	48880	48880	68640	68640) -17868.50	19760	9880	-		i. Rs.4890.00 allowed as a compensation of trees ii. Rights of owners
18 1. Smt.Zinatbibi wd/o	Ag	43	18	24406.00	231857	231857	36	18676	182091	182091	317492	317492	2 -55591	135401	67700.5	-		in final plots as per their shares in original plot i. Rs. 5825.00 allowed
Abdulshakar 2. Shri Abdulsamad Abdulshkar 3. Shri Ahmed Abdulshkar 4. Shri Abdulhai Abdulshakar 5. Smt.Sugrabibi " 6. Smt.Salmabibi "		832				5825 237682	(T)											as a compensation of trees. ii. Rights of owners in final plot as per their shares in original plot
 Smt.Narmadaben wd/o Mansukhlal Sakarlal Smt.Hasumatiben D/o Mansukhlal Sakarlal Smt.Jaswantiben D/o Mansukhlal Sakarlal Smt.Nirmalaben D/o Mansukhlal Sakarlal Smt.Bhanumatiben D/o Mansukhlal Sakarlal 	Ag	76/B/P 831	19/A	3538	31842	31842 5220 37062		2762	24858	24858	42120.50	42120.50) -12204	17262.5	8631.25	-		i. Rights of owners in final plot as per their shares in original plot ii. Rs.5220/- allowed as a compensation of trees
9/2 Shri Jayantilal Sakarlal New Holder :- Shri Jayantilal Sakarlal as a G/o minor Rameshchandra Jayntilal	Ag	76/B 830	19/B	3449	31041	31041 2030 33071	44 (T)	2794	25146	25146	42608.50	42608.50) -7925	17462.5	8731.25	-		i. Rights of owners in final plot as per their shares in original plot ii. Rs.2030/- allowed as a compensation of trees
 9/3 Shri Natvarlal Sakarlal New Holder :- 1. Shri Natvarlal sakarlal 2. Shri Harishchandra Natvarlal 3. Shri Vasudev Natvarlal 4. Shri Subhashchandra Natvarlal 5 Shri Dinesh Natvarlal 6 Shri Shashikant Natvarlal 	С	76/A/P 829	19/C	3425	35962.50	35962.50 150 36112.50	45 (T)	2864	30072	30072	42244	42244	4 -6040.50	12172	6086	-		 i. Rights of owners in final plot as per their shares in original plot ii. Rs.150.00 allowed as a compensation of trees
 7 Shri Rajubhai Natvarlal 19/4 Shri Hasmukhlal Sakarlal New Holder :- 1. Shri Maheshchandra Hasmukhlal 2. Shri Hasmukhlal Sakarlal as a G/o minor Indrajit Hasmukhlal 	С	76/A/P 828	19/D	3604	37842	37842 1195 39037		2987	31363.50	31363.50	45551.75	45551.75	5 -7673.50	14188.25	7094.13	-		i. Rights of owners in final plot as per their shares in original plot ii. Rs.1195/- allowed as a compensation of trees
20 Shri Ganpatrai Divajee Sindhes	Ag Ag	75,77/A/1 826 822	20 i.	6356.1 1706.46 8062.56 e. 8063.00	76598.50	76588.50 2860.00 79458.50	50 (TS)	6640	56440	56440	97940	97940) -23018.50	41500	20750	-		Rs.2860/- allowed as a compensation for trees and Kachaha structure
21 1.Shri Asit Jamnadas	С	77	21	1742	17420	17420	48	1472	14720	14720	20240	20240	-3050	5520	2760	_		i. Rights of owners in

							FI	NAL TO	WN PLANNIN	G SCHEME	RM - F SURAT NO.6 Rule 21 & 3		-KHATODAR	A)					
			1		Ortete	- Dist			REDISTRIB	JTION AND	VALUATION		NT	Orability	la concernant.	Qualification	A dalliti an An An An	Mad alarma and	
					Origin	al Plot VALUE IN	I RUPEES			FINA	L PLOT VALUE IN	RUPEES		Contribution(+) compen	Increment (section 78)	Contribution (Section 79) 50		Net demand from (+) or by	
										Undev	eloped		eloped	sation(-) (section 80)	Column 10(a) minus Column	% of Column 12	from (-) Contribution to	owner being the addition of	
ase No.	NAME OF OWNER	Tenure	City/R Survey Number	Number	Area in sq.Mtr.	Without reference to value of Structures in Rs. P.	Inclusive of Structures in Rs.P.	Number	Area in sq.Mtr.	Without reference to value of Structures in Rs. P.	Inclusive of Structures in Rs. P.	Without reference to value of Structures in Rs. P.	Inclusive of Structures in Rs. P.	Column 9(b) minus Column 6(b)	9(a)	-	be made under other sections in Rs. P.	Columns 11,13,14 in Rs. P.	
	2	3	3(a)	4	5	6(a)	6(b)	7	8	9(a)	9(b)	10(a)	10(b)	11	12	13	14	15	
	Halatwala 2. Shri Mayank Jamnadas Halatwala 3. Shri Shreyash Jamnadas Halatwala		A + B Hissa-2 823				350 17477	(T)											final plot as per their shares in original plot ii. Rs.350/- allowed as a copensation for trees
	1.Shri Taherbhai Ibrahimbhai Kinkhabwala New Holder:- 2.Smt.Sirinben wd/o Ibrahimbhai Yusufali Kinkhabwala 3.Smt.Saminabai Ibrahimbhai Kinkhabwala 4.Smt.Zarara Aliashavara	C C	77/A 195 <u>Hissa-3</u> 824 825	22	1065.75 950.62 2016.37 i.e. 2016.0	20160 0	20160	49	1699	16990	16990	22511.75	22511.75	-3170	5521.75	2760.88	-	-409.12	i. Rights of owners in final plot as per their shares in original plot
3	Ibrahim Kinkhabwala 5.Smt.Rasidabai Ibrahim Kihnkhabwala 1.Shri Aurovil Co.Op. Housing Society Ltd. 2.Smt.Ushaben Thakordas as a G/o minor Sanjay Thakordas 3.Bhupendra Thakordas 4.Rameshchandra Thakordas 5.Rajendraprasad Farasram	С	74 827	23	31721.00	253768	253768	51	23447	187576	187576	310672.75	310672.75	-66192	123096.75	61548.38	-	-4643.62	i. Rights of owners in final plot as per their shares in original plot
	6. Thakordas Ranchhoddas as a G/o minor Jagdishchandra Thakordas 7. Bipinchandra Thakordas 8. Jaychandra Thakordas 9. Smt. Jashwantiben Arvindlal Bhagvatiben Hiralal Nirmalaben Umedram Varshaben Harishchandra 10. Gulabben wd/o Shri Becharbhai Khushaldas																		
1	Shri Ishwarlal Sagrdas	New	157 864	24	12147	97176	97176	55	9313	74504	74504	123397.25	123397.25	-22672	48893.25	24446.62	-	+1774.62	Rights of Collector for State Govt.receive compensation as per prevailling rules maintained
	1. Smt.Rajniben Bhalchandra 2. Smt.Kusumben Chimanlal	C C	192/P 866 867	25	Grand Total 8505 58.22 58.22	68040	68040	56	8658	69264	69264	123376.50	123376.50	+1224	54112.50	2705625	-	+28280.25	The amount of net demand should be distributed by the
	Khatiwala 3. Shri Narottambhai	С	868		58.22														total net plotted area of the final plot and
	Parbhubhai 4. Shri Mohanbhai Kikabhai 5. Shri Balubhai Gurjibhai Patel	C C	869 870		58.91 58.22														should be paid by the owners in proportion to the area held by them in the final plot
	6. Shri Arvindlal Ratilal 7. Smt.Laxmiben Parbhubhai	C C	871 872		58.22 58.22														
	Dhanabhai 8. Smt.Revaben D/o	С	873		58.91														
	Shankarbhai Butabhai 9. Smt.Parvatiben D/o	с	874		58.91														
	Govindbhai Naranbhai 10.Shri Govindsi Naranbhai	С	875 876		58.22 58.22														
	11.Shri Bhagvandas	С	877 878		58.22 58.22														
	Jagjivandas 12.Smt.Bhikhiben D/o Chhaganbhai Ditabhai 13.Shri Dahyabhai Kalidas 14.Shri Hirabhai Vithhaldas 15.Smt.Jakorben Hiralal 16.Shri Hiralal Vithhaldas Smt.Jekorben Hiralal	C C C C C C	879 880 881 882 883 883		58.22 58.22 58.22 58.22 58.22 58.22 58.22														

							F	INAL TO		NG SCHEME (See	e Rule 21 &	35)	A-KHATODAR	A)				
					Origin	nal Plot			REDISTRIE	BUTION AND	AL PLOT	NSIAIEME	=N I	Contribution(Incromont	Contribution	Addition to (+)	N
					Ungii		RUPEES			FIINA		N RUPEES		+) compen	Increment (section 78)	(Section 79) 50		N fror
						VALUE III				Lindev	reloped		veloped	sation(-)		% of Column	from (-)	0
						VA Pala and				Without		Without	Inclusive of	(section 80)	minus Column	12	Contribution to	the
Case No.	NAME OF OWNER	Tenure	City/R Survey Number	Number	Area in sq.Mtr.	Without reference to value of Structures in Rs. P.	Inclusive of Structures in Rs.P.	Number	Area in sq.Mtr.	reference to value of Structures in Rs. P.	Inclusive of Structures in Rs. P.	reference to value of Structures in Rs. P.	Structures in Rs. P.	Column 9(b) minus Column 6(b)	9(a) in Rs. P.		be made under other sections in Rs. P.	
1	2	3	3(a)	4	5	6(a)	6(b)	7	8	9(a)	9(b)	10(a)	10(b)	11	12	13	14	
	17.Shri Jivanbhai Jogibhai	С	885		58.22													
	18.Smt.Laxmiben Jivanji 19.Shri Natwarlal Narandas	C C	886 887		58.22 58.91													
	20.Smt.Vabitaben Rajnikant	c	888		58.22													
	Zaveri	Ŭ	000		50.22													
	Shri Rameshbhai Vadilal	С	889		58.22													
	Zaveri																	
	21.Shri Jayantilal Lallubhai	С	890		58.22	1												
	Smt.Vadanben Jayantilal	0	001		50.00													
	22.Shri Chhibubhai Makanbhai Rathod	С	891		58.22													
	Shri Balubhai																	
	Chhaganbhai Dudhawala																	
	23.Shri Chhaganbhai	С	892		58.22													
	Navajibhai																	
	24.Shri Amratlal Chhaganlal	С	893		58.91													
	25.Smt.Ansuyaben Natwarlal	С	894		58.22													
	Sukharamwala 26.Bai Diwaliben Maganbhai	С	895		58.22													
	Patel	Ŭ	000		50.22													
	27.Smt.Bhanuben Dahyabhai	С	896		58.22													
	28.Shri Mangaldas Budhaji	С	897		58.22													
	Devkaram																	
	29.Smt.Narmadaben	С	898		58.22													
	Nagindas 30.Smt.Santeshwari	С	899		58.91													
	Ramswarup	Ŭ	000		50.51													
	31.Shri Amrutlal Gopaldas	С	900		58.91													
	32.Shri Natvarlal	С	901		58.22													
	Bukhanchand																	
	33.Smt.Sushilaben	С	902		58.22													
	Jayantilal Dalal 34.Shri Chandrakant	С	903		58.22	,												
	Ishwarlal DAlal	U	303		50.22													
	35.Shri Kantilal	С	904		58.22													
	Chhaganlal Dalal																	
	36.Shri Dhirajlal	С	905		58.22	1												
	Premshankar Raval	С	906		58.91													
	37.Shri Naranrao Ukaji	C C	907 908		58.22 58.22													
	38.Shri Jayantilal Ambaram	c	908		58.22													
	oo.onn ouyunnun yanburunn	č	910		58.22													
	39.Shri Kishanbhai Raghuvir	С	911		58.22													
	40.Smt.Taraben	С	912		58.22													
	Ayodhyaprasad Tripathi	С	913		58.22													
	41.Shri Gangaram Kautik	С	914		58.22													
	More 42.Shri Ganesrao Vamanrao	С	915		58.22													
	Maned Patil	Ŭ	010		50.22													
	43.Shri Yashvantrai	С	916		58.22													
	Gangaram Patil																	
	44.Shri Harishchandra	С	917		58.91													
	Alsih Babubhai Chhotalal Ghariwala	С	918		58.22													
	45.Shri Madhusudan	С	919		58.22													
	Hiralal Bhatt	Ĭ	010		00.22													
	46.Shri Vinodkumar	С	920		58.22	1												
	Champaklal																	
	47.Smt.Pravinaben Rasiklal	С	921		58.22													
	Trivedi 48.Shri Hasmukhlal	С	922		58.22													
	Gaurishankar Vyas	c	922 923		58.22													
	49.Shri Rameshbhai N. Bhatt	c	924		58.91													
		č	925		58.22													
	50.Shri Rasiklal	С	926		58.22													
	Maganlal Kanakiwala	C C	927 928		58.22 58.22													
		C	928 929		58.22													
	51.Shri Rishikesh	c	929		58.91													
	Sumanlal Pandya				00.01													
	52.Shri Mahendra Kantilal	С	931		58.22													
	Vyas	С	932		58.22													
	53.Shri Prafulbhai	С	933	1	58.22		1			1	1	1			1			1



		_							REDISTRIB			N STATEME	NT	-		-			
					Origin	al Plot VALUE IN	RUPFES	 		FINA		N RUPEES		Contribution(+) compen	Increment (section 78)	Contribution (Section 79) 50	Addition to (+) or deduction	Net demand from (+) or by	
						W (LOL 11)				Undev			eloped	sation(-)	Column 10(a)	% of Column	from (-)	owner being	
Case No.	NAME OF OWNER	Tenure	City/R Survey Number	Number	Area in sq.Mtr.	Without reference to value of Structures in Rs. P.	Inclusive of Structures in Rs.P.	Number	Area in sq.Mtr.	Without reference to value of Structures in Rs. P.	Inclusive of Structures in Rs. P.	Without reference to value of Structures in Rs. P.	Inclusive of Structures in Rs. P.	(section 80) Column 9(b) minus Column 6(b)	minus Column 9(a) in Rs. P.		Contribution to be made under other sections in Rs. P.		
1	2		3(a)	4	5	6(a)	6(b)	7	0	9(a)	9(b)	10(a)	10(b)	11	12	13	14	15	16
1	Lalubhai Chudawala	3 C	934	4	5 58.22	6(a)	6(D)	/	8	9(a)	9(0)	10(a)	10(b)		12	13	14	10	10
	54.Shri Champaklal	С	935		58.22														
	Maganlal Tanawala From Sr.No.1 to 54 as above	С	936		3819.5														
		C	865		601.44														
					8504.62 i.e. 8505.00														
					i.e. 6505.00														
	Shri Sarvodaya Nagar	Ag	192/P	26	13925	111400			11068	88544	88544	157719	157719	-23257	69175	34587.50	-		Rs.401.00 allowed as
	Beckward Class Co-Op. Housing		863				401	(S)											a compensation for
	Society Ltd.						111801												structure
	1.Smt.Parvatiben Kanchanlal	Ag	73	27	8126	65008	65008	60	6411	51288	51288	97767.75	97767.75	-13720	46479.75	23239.88	-		Rights of owners in
	2.Smt.Gangaben Dahyabhai	_	862																final plot,as per their
																			Shares in original plot
28/1	1.Sumangal Prabhat Co.Op.	Ag	44/2	28/A	36322	290576	290576		24927			380136.75							
	Housing Society Ltd.		860					29	3695			52653.75							
	Chief Promotor Shri Arunkumar Chimanlal							23	1787 30409		243272	25464.75 458255.25	458255.25	-47304	214983.25	107491.62	_	+60187 62	Net amount as in col.15
	2.Anandmangal Co.Op.								00400	210212	210212	400200.20	400200.20	47004	214000.20	101-101.02			should be distributed
	Housing Society Ltd.																		by the total net plotted
	 Indu Apartment Co.Op. Housing Society Ltd. 																		area of the final plots and should be paid by
	4.Smt.Padmaben Hasmukhlal																		the owners in proportion
	(sub plot No.6)																		to the area held by
	5.Shri Kanubhai																		them in the final plot.
	Ochchhavlal Shah																		
	(Sub Plot No.7) 6.Smt.Vidyagauri Chimanlal																		
	(Sub Plot No.8)																		
	7.Shri Bhogilal Tulsidas																		
	(Sub Plot No.9)																		
	8.Shri Jayantilal Ratilal Mandirwalal																		
	(Sub Plot No.10)																		
	9.Shri Chandravadan																		
	Mohanlal Tailor																		
	(Sub Plot No.11) 10.Shri Madhukar Vadilal																		
	Parikh																		
	(Sub Plot No.12)																		
	11.Shri Rashmikant Survirlal																		
	(Sub Plot No.13) 12.Sudhaben Rashmikant																		
	(Sub Plot No.14)																		
	13.Shri Anirudh Kanubhai																		
	Desia (Sub Plot No. 15)																		
	(Sub Plot No.15) 14.Shri Pravinchandra																		
	Nagindas																		
	(Plot No.16)																		
	15.Shri Umedram Ganpatram																		
	(Plot No.17) 16 Shri Vasantlal Chunilal																		
	16.Shri Vasantlal Chunilal (Sub Plot No.18)																		
	17.Shri Harendrakumar																		
	Jayantilal																		
	(Sub Plot No.19)																		
	18.Smt.Sushilaben Vasantlal																		
	(Sub Plot No.20)																		
	19.Smt.Sudharani																		
	Rajeshwarprasad																		
	(Sub Plot No.21)																		
	20.Smt.Chanchalben Sarabhai																		
	(Sub Plot No.23)																		
28/2	1.Shri Maganbhai Somabhai	Ag	44/1	28/B	25592	179144	179144		14792			210786							
	himself & as a g/o minor Ishwarlal Maganlal		861					25	3304 18096			53690 264476		-50820	136152	68076	-	+17256	The amount of
	Bharatkumar Maganlal								10090	120024	120024	204470	204410	-30020	100102	00070	_		Compensation as in
	Mehendra Maganlal	1	1							1		1				1			Col.11 and the amount


							FI	NAL TO			e Rule 21 &	35)	A-KHATODAR	A)				
					Origir	nal Plot			1	FINA	AL PLOT			Contribution(Increment	Contribution	Addition to (+)	
						VALUE IN	N RUPEES			Undev		N RUPEES	veloped	+) compen sation(-)	(section 78) Column 10(a)	(Section 79) 50 % of Column		froi
Case No.		Tenure	City/R Survey Number	Number	Area in sq.Mtr.	Without reference to value of Structures in Rs. P.	Inclusive of Structures in Rs.P.	Number	Area in sq.Mtr.	Without reference to value of Structures in Rs. P.	Inclusive of Structures in Rs. P.	Without reference to value of Structures in Rs. P.	Inclusive of Structures in Rs. P.	(section 80) Column 9(b) minus Column 6(b)	minus Column 9(a)	12	Contribution to be made under other sections in Rs. P.	the r
1	2	3	3(a)	4	5	6(a)	6(b)	7	8	9(a)	9(b)	10(a)	10(b)	11	12	13	14	
	 Shri Madanlal Somabhai Shri Kanchanlal Somabhai Shri Natvarlal Somabhai Shri Natvarlal Somabhai Shri Natvarlal Somabhai Shri Najnikant Jagmohandas (Sub Plot No.1) Shri Sumantrai Chhotubhai Desai (Sub Plot No.2) Shri Avind Ambaram (Sub Plot No.3) Shri Arvind Ambaram (Sub Plot No.4) Shri Shirishchandra Thakordas Desai (Sub Plot No.4) Shri Arvind Ambaram (Sub Plot No.5) Shri Jaysukhlal Dayaram Mavawala (Sub Plot No.6) Shri Kishorchandra Yhei Vactor Shri Kantilal Manibhai (Sub Plot No.7) Shri Kantilal Manibhai (Sub Plot No.7) Shri Kantilal Manibhai (Sub Plot No.10) Shri Kantilal Manibhai (Sub Plot No.10) Shri Kanchanlal Natvarlal (Sub Plot No.10) Shri Kanchanlal Natvarlal (Sub Plot No.11) Shri Kiritkumar Dolatrai Parikh (Sub Plot No.12) Shri Kiritkumar Shantilal Kothari (Sub Plot No.13) Shri Kiritkumar Shantilal Kothari (Sub Plot No.13) Shri Kiritkumar Shantilal Kothari (Sub Plot No.15) Shri Pirash Chhotubhai (Sub Plot No.16) 																	
29	Shanskar Nagar Co.Op. Housing Society Ltd.	C C C C	72/P 995 to 1018 1022 to 1043 1047 to 1058 1059 1061	29/A/1	Gr. Total 12582 3355.40 3152.42 1513.97 436.09 4123.92 12581.80 i.e. 12582.00		119529	65	10896	103512	103512	2 171612	2 171612	-16017	68100	3405() -	
30	Shri Dashrathlal Dhansukhlal Pachichigar	с с с с с с с с с с	72/B 1060 993 994 1019 1020 1045 1046	29/A/2/1 20/A	3253.27 193.96 163.96 163.96 163.96 53.49 74.18 4066.78 195.19	32536	32536	64	1898	18031	18031	29893.50	0 29893.50	-18405	11862.50	5931.2	5 -	

Net demand om (+) or by owner being ne addition of Columns 11,13,14 in Rs. P.	
15	16
61	16 of contribution as in Col.13 should be shed amount the owners as per the terms of lesse deed
+18033	
-12473.75	


							FI			G SCHEME S	Rule 21 & 3	35)	-KHATODAR	A)					
					Origin				REDISTRIB		. PLOT		NI	Contribution(Increment	Contribution	Addition to (+)	Net demand	
						VALUE IN	RUPEES			Undeve		I RUPEES Deve	eloped	+) compen sation(-)	(section 78) Column 10(a)	(Section 79) 50 % of Column	from (-)	from (+) or by owner being	
ase Io.	NAME OF OWNER	Tenure	City/R Survey Number	Number	Area in sq.Mtr.	Without reference to value of Structures in Rs. P.	Inclusive of Structures in Rs.P.	Number	Area in sq.Mtr.	Without reference to value of Structures in Rs. P.	Inclusive of Structures in Rs. P.	Without reference to value of Structures in Rs. P.	Inclusive of Structures in Rs. P.	(section 80) Column 9(b) minus Column 6(b)	minus Column 9(a) in Rs. P.	12	Contribution to be made under other sections in Rs. P.	the addition of Columns 11,13,14 in Rs. P.	BEMARKS
	2	3	3(a)	4	5	6(a)	6(b)	7	8	9(a)	9(b)	10(a)	10(b)	11	12	13	14	15	16
		С	1044	2/2	195.19 390.38 4457.16 i.e. 4457.00	3900 36436	3900 36436												
1	Shri Sureshchandra Chunilal Choksi	C C	72/P 973 974	29/B/1	208.77 162.28 371.03 i.e. 371.00	4081	4081 170 4251	66 (F)	428	4708	4708	7383	7383	+457	2675	1337.50	-	+1794.50	Rs.170/- allowed for shifting the wire fencing
	Smt.Dhanvidyaben Chimanlal Shah	С	72/P 975 to 977	29/B/2	438.00	4818	4818 182 5000	67 (F)	496	5456	5456	8556	8556	+456	3090	1545	-	+2001	Rs.182/- allowed for shifting the wire fencing
	Bai Naliniben Sureshchandra Modi	С	72/P 978 to 981	29/B/3	594	6534	6534 215 6749	68 (F)	638	4818	4818	7993.50	7993.50	-1931	3175.50	1587.75	-	-343.25	Rs.215/- allowed for shifting the wire fencing
	Bai Chandravatiben Dhansukhlal Pachichigar	С	72/P 983 to 989	29/B/4	981	10791	10791 400.50 11191.50	69 (F)	1089	11979	11979	19874.25	19874.25	+787.50	7895.25	3947.63	-	+4735.13	Rs.400.50/-allwoed for shifting the wire fencing
	Smt.Jayprabhaben Krishnavadan Pachichigar	С	72/P 990 to 992 995	29/B/5	554	6094	6094 174 6268	70 (F)	580	6380	6380	10585	10585	+112	4205	2102.50	-	+2214.50	Rs.174/-allwoed for shifting the wire fencing
	Shri Krishnavadan Dhansukhlal Pachichigar	С	72/P 956 to 959	29/B/6	572	6292	6292	71	663	7293	7293	12099.75	12099.75	+1001	4806.75	2403.38	-	+3404.38	
,	Shri Ranvir Dhansukhlal Pachichigar	С	72/P 960 to 963	29/B/7/1	602	6622	6622.00 157.50 6777.50	72 (F)	569	6259	6259	9815.25	9815.25	-518.5	3556.25	1778.13	-	+1259.63	Rs.157.50 allowed for shifting the wire fencing
		С С С С	72/P 949 950 953 954	29/B/7/2	621	6831	6831 243 7074	77 (F)	476	5236	5236	8687	8687	-1838 -2356.5	3451 6531.25	1725.50 3265.63			Rs.243=00 allawed for shifting the wire fancing An increment is reduced 1/- Rs. sq.mt.
	Shri Pankajkumar Sureshchandra Modi	С	72/P 964 to 966	29/B/8	509	5599	5599 -201.50 5800.50	73 (F)	467	5137	5137	8055.75	8055.75	-663.50	2918.75	1459.38	-	+795.88	Rs.201.50 allowed for shifting the wire fencing.
9	1.Shri Thakorbhai Bhaichand Shah 2.Shri Naginchandra Govindji Shah	С	72/P 967 to 969	29/B/9	516.00	5676	5676	74	516	5676	5676	7869	7869	-	2193	1096.50	-	+1096.50	Rights of owners in final plot,as per their shares in original plot
	Shri Taherbhai Abbasbhai Kakajiwala	С	72/P 970 to 972	29/B/10	584	6424	6424	75	584	6424	6424	8906	8906	-	2482	1241	-	+1241	
	Shri Dashratlal Dhansukhlal Pachichigar	С	72/P 935 to 941	29/B/11/1	Grand total 1822 651.89	20497.50	20497.50 214.00 281.00		2175	24468.75	24468.75	40237.50	40237.50	+3476.25	15768.75	7884.38	-	+11360.63	i.Rs.214.00 allowed for shifting the wire fencing
		C C	72/P 942 to 948 72/P	29/B//11/2 29/B/11/3			20992.50												ii.Rs.281/- allowed for shifting the wire fencing
	Shri Dashrathlal Dhansukhlal Pachichigar	с	915 to 952 72/P 982	29/B/12	3225 (Road land)	-	-	-	-	-	-	-	-	-	-	-	-		
	1.Shri Kanchanlal Thakorbhai 2.Shri Naniben Thakorbhai 3.Shri Natvarlal Hasmukhbhai 4.Shri Hasmukhlal Kanjibhai	Ag Ag	66/P 1065/P 1062	30/A 30/B	G.T. 7110.0 6266.62 843.25		72969	112	5431	55667.75	55667.75	97758	97758	-17301.25	42090.25	21045.12	-	+3743.87	Rights of owners in final plot as per their shares in original plot
4	Shri Dayalji Kasanji Bhatakar	Ag Ag	67 1063 1064	31/A 31/B	5962.40 2364.91	62601 21285													

									(See	Rule 21 & 3	35)							
								REDISTRIB	UTION AND	ALUATION		NT						
				Origina	al Plot VALUE IN	RUPEES			FINAL	. PLOT VALUE IN	I RUPEES		Contribution(+) compen	Increment (section 78)	Contribution (Section 79) 50	Addition to (+) or deduction	Net demand from (+) or by	
									Undeve		Deve	eloped	sation(-) (section 80)	Column 10(a) minus Column	% of Column 12	from (-) Contribution to	owner being	
SE NAME OF OWNER	Tenure	City/R Survey Number	Number	Area in sq.Mtr.	Without reference to value of Structures in Rs. P.	Inclusive of Structures in Rs.P.	Number	Area in sq.Mtr.	Without reference to value of Structures in Rs. P.	Inclusive of Structures in Rs. P.	Without reference to value of Structures in Rs. P.	Inclusive of Structures in Rs. P.	Column 9(b) minus Column 6(b)	9(a)	12	be made under other sections in Rs. P.	Columns 11,13,14 in Rs. P.	REMARKS
2	3	3(a)	4	5	6(a)	6(b)	7	8	9(a)	9(b)	10(a)	10(b)	11	12	13	14	15	16
				8327.31 i.e. 8327.0	83886 0	83886	80	6206	65163	65163	97744.50	97744.50	-18723	32581.50	16290.75	-	-2432.25	
1.Shri Kanchanlal Thakorbhai	Ag	66/P																
2.Smt.Mani Thakorbhai 3.Shri Natvarlal Hasmukhlal		1965/P	32/A +	20316.5	182848.50	182848.50	111 +	15798	142182	142182	240919.50	240919.50						i.Rights of owners in final plot as per
4.Shri Hasmukhlal Kanjibhai Shri Kanchanlal Thakorbhai	Ag	1078	32/B	3310.37	31445.00	31445 +15	82 (T)	2120	20140	20140	31270	31270						their shares in original plot
Smt.Maniben Thakorbhai				23626.87	214293.50	214308.50	(1)	17918	162322	162322	272189.5	272189.5	-51986.50	109867.50	54933.75	j -	+2947.25	
				i.e. 23627.0	0													ii.Rs.15/- allowed as a compensation for
1.Smt.Mehrajbibi Jafrminya	Ag	45																a trees.
2.Smt.Kulsambibi D/o Fatehmohmad Mistry and	. '9	1066	33	132.00	108900.00	108900.00	113	8093	68790.50		131511.25							i.Rights of owners in final plot as per
w/o Abdulrahman							27	1882			29641.50	4044						their shares in
Chhotuminya Battiwala	s							9975	83846.50	83846.50	161152.75	161152.75	-25053.50	77306.25	38653.13	-	+13599.63	original plot
(Shri Abdulrazak Banuminya) Jantanagar Tanaments Co.	Old	46/1 1067	34/A	10773.87	80805	80805	118	4940	37050		72865							Riths of Collector for State Govt. in
Op.Housing Soicety Ltd.							24 57	2565 225	19237.50		41681.25 3543.75							Land of F.P.No.117 to receive compensation
							57	162	1539.00	5000 -	2551.50	100011-50	000.11	00077 50	00000 ==		0.000	as per prevailling rules
									5964.00	59964		120641.50	-20841	60677.50	30338.75	-	9497.75	maintained considering the land of new
	New	46/2 1071	34/B	4095.09			117	10646	79845	79845	172997.50	172997.50	-28417.50	93152.50	46576.25	5	18158.75	tenure of O.P.34/B (2) Rights to received
	New	46/3 1072	-	10330.67	108262.50	108262.50												compensation as in Col.11 and to pay the
				25209.00	189067.50	189067.50		18538	139809	139809	293639.00	293639.00	-49258.50	153830	76915	5	+27656.50	incremental contribution as in Col.13 should be as per the terms of the sale-deed between the original owners and the society.
1- Bai Kanta wd/o Thakorlal Ranchhodji		1/1	35	GT: 35533.00	248731	248731 +90	121 (T)	27595	193165	193165	393228.75	393228.754	-55655	200063.75	100031.38	8 -	+44375.88	1- The amount of compensation is as
	С	1426		28.00		248821												Col.11 should be paid to the owner of
	C C	1427 1466		80.77 90.74														C.T.S.No.1583 & 2009 who looses the land.
	C C	1476 1497		369.35 2479.31														2- Rights of owners
	Ŭ	To 1504		2110.01														in final plot as per their shares in
	С	1510		938.90														original plot except
	С	1580 To		16558.13														the owner of No.1583, 2009 in respect of
	Ag	1582 1583																the area of the same C.T.S.NO.
	C	2009		1332.70														3- The amount of
																		contribution as in
2- 1.Shri Haribhai Muljibhai	С	1/1 1547		67.47														Col.13 should be distributed by the
(Sub plot No.30/B) 2.Shri Naranbhai	С	1536		60.41														total net plotted area of the final plot and
Dashrathbhai (Sub plot No.32/1)																		should be paid by the owners in proportion
3.Smt. Ushaben	С	1527		81.60														to the area held by
Subhashchandra (Sub.plot No.21/B)																		them in final plot.
4.Shri Zaverbhai Jivanbhai (Sub plot No.117/B,110/A)	С	1519 1491		79.05 77.77														4- Rs.90/- allowed as compensation for
5.Smt.Oitaben Farasram Khatri	С	1477		78.69														trees
(sub plot No.103/A) 6.Shri Babubhai Jorabhai Desai	С	1528		82.56														
(Sub plot No.122/A) 7.Smt.Santiben	с	1465		91.80														
Bhagubhai																		
8.Shri Bhudhabhai	С	1463	1	91.80		I	I I		i I			l I		I I		1		l


							F	INAL TO		NG SCHEME (See	e Rule 21 &	35)	A-KHATODAR	A)				
					Origin	nal Plot			REDISTRI	BUTION AND	VALUATIO AL PLOT	N STATEME	-NT	Contribution(Increment	Contribution	Addition to (+)	N
					Uligii		N RUPEES			FINA		N RUPEES		+) compen	(section 78)	(Section 79) 50		fron
								-		Undev	reloped		veloped	sation(-)	Column 10(a)	% of Column	from (-)	0\
						Without				Without	1	Without	Inclusive of	(section 80)	minus Column	12	Contribution to	
Case No.	NAME OF OWNER	Tenure	City/R Survey Number	Number	Area in sq.Mtr.	reference to value of Structures in Rs. P.	Inclusive of Structures in Rs.P.	Number	Area in sq.Mtr.	reference to value of Structures in Rs. P.	Inclusive of Structures in Rs. P.	reference to value of Structures in Rs. P.	Structures in Rs. P.	Column 9(b) minus Column 6(b)	9(a) in Rs. P.		be made under other sections in Rs. P.	
											10.11							
1	2 Chhanabhai	3	3(a)	4	5	6(a)	6(b)	7	8	9(a)	9(b)	10(a)	10(b)	11	12	13	14	
	(Sub plot No.72/B)																	
	9.Shri Annjibhai	С	1462		90.73													
	Mangabhai																	
	(Sub plot No.72/A)	0	1438		85.74													
	10.Shri Veljibhai Vastabhai (Sub Plot No.60/A,60/B)	C C	1430		85.14													
	11.Shri Narottambhai	č	1450		64.81													
	Zinabhai																	
	(Sub plot No.66/A)																	
	12.Shri Bhnabhai Budhabhai Ahir	С	1550 1551		70.73 69.91													
	(Sub plot No.38/A, 38/B)		1551		09.91													
	13.Smt. Dahiben Dhansukhlal	С	1546		67.62													
	Sub plot No. 36/A)																	
	14.Shri Fakirbhai Muljibhai	С	1548		68.80													
	Ahir	С	1549		69.10													
	(Sub Plot No.37/A, 37/B) 15.Ratanbhai Makanbhai	С	1540		63.24													
	Sub plot No.33/A, 33/B)	c	1541		63.87													
	16.Smt.Budhiben	С	1567		77.64													
	Nathubhai Ahir																	
	(Sub plot No.46/B) 17.Shri Babubhai Zinabhai	С	1452		71.06													
	Patel	C	1452		71.00													
	(Sub plot No.67/A)																	
	(Sub plot No.73/B)																	
	18.Smt.Bhikhiben Dahyabhai	С	1455		80.30													
	(Sub Plot No.68/B)	0	1500		97.07													
	19.Shri Dharamsinh Arjunsinh Rayka	C C	1533 1470		87.97 89.76													
	(Sub Plot No.99/B,110/A	c	1471		87.76													
	101/A,101/B,100/B)	С	1472		90.51													
		С	1473		89.46													
	20.Smt.Dinuben Lalitkumar Smt.Diwaliben Narsinhbhai (Sub Plot No.106/A)	С	1483		77.77													
	21.Shri Kalidas Chhanabhai	С	1492		78.69													
	(Sub Plot No.110/B,111/A	С	1493		78.69													
	111/B) 22.Shri Ranchhoddas Alidas	C C	1494 1518		78.69 79.98													
	(Sub PlotNo.117/A)	C	1010		79.90													
	23.Shri Mangubhai Ramubhai Ahir (Sub Plot No.44/A)	С	1562		74.07													
	24.Smt.Kamuben Mansukhlal	С	1563		73.84													
	(Sub Plot No.44/B)																	
	25.Shri Rameshbhai	С	1564		75.14													
	Parsottambhai (Sub PlotNo.45/A,45/B)	С	1565		74.59													
	26.Shri Dolatbhai Parbhubhai Patel	С	1566		74.60													
	(Sub Plot No.46/A) 27.Smt.Benaben Dahyabhai	С	1572		79.98													
	Ahir	c	1572		79.98													
	(Sub Plot No.49/A,49/B)																	
	28.Smt.Benaben Babubhai	С	1575		82.76													
	Patel	С	1576		84.06													
	(Sub Plot No.50/B,50/A) 29.Shri Ratilal Jethabhai Rana	С	1577		83.41													
	(Sub Plot No.51/B)	_	4.550															
	30.Shri Balubhai	C C	1578 1579		84.81													
	Narottambhai (Sub Plot No.52/A,52/B)	C	1579		84.68													
	31.Shri Parbhubhai Babubhai Ahir	С	1457		85.14													
	(Sub Plot No.69/B) 32.Smt.Kikiben Pranjivandas Badami	С	1460		90.74													
	(Sub Plot No.70/B)	-																
	33.Smt.Parvatiben Pranlal Badami	С	1461		91.80													



							F	INAL TO		NG SCHEME (See	e Rule 21 &	35)	A-KHATODAR	(A)				
				1	Origin	al Plot			REDISTRI	BUTION AND	VALUATIO AL PLOT	N STATEME	ENT	Contribution(Increment	Contribution	Addition to (+)	N
					Ungii		RUPEES			FINA		N RUPEES		Contribution(+) compen	(section 78)	(Section 79) 50		fror
								1		Undev	reloped		veloped	sation(-)	Column 10(a)	% of Column	from (-)	0
Case No.	NAME OF OWNER	Tenure	City/R Survey Number	Number	Area in sq.Mtr.	Without reference to value of Structures in Rs. P.	Inclusive of Structures in Rs.P.	Number	Area in sq.Mtr.	Without reference to value of Structures in Rs. P.	Inclusive of Structures in Rs. P.	Without reference to value of Structures in Rs. P.	Rs. P.	(section 80) Column 9(b) minus Column 6(b)	minus Column 9(a) in Rs. P.	12	Contribution to be made under other sections in Rs. P.	r
L																		
1	2 (Sub Plot No.71/B)	3	3(a)	4	5	6(a)	6(b)	7	8	9(a)	9(b)	10(a)	10(b)	11	12	13	14	
	34.Shri Sukhabhai Ratanji Ahir	С	1464		90.73													
	(Sub Plot No.73/A) 35.Smt.Naniben Nanubhai Ahri	С	1459		90.36													
	(Sub Plot No.70/B) 36.Shri Nanubhai Balubhai Ahri	С	1456		81.60													
	(Sub Plot No.69/A) 37.Shri Ramubhai Sukhabhai Ahir	С	1574		80.81													
	(Sub Plot No.50/A) 38.Smt.Jeliben Naranbhai Patel	C C	1570 1571		79.98 79.05													
	(Sub Plot No.48/A,48/B) 39.Smt.Shantaben Naranbhai Ahir	C C	1542 1543		65.36 65.24													
	(Sub Plot No.34/A,34/B) 40.Smt.Devaliben Devabhai Ahir	C C	1544 1545		66.43 66.09													
	(Sub Plot No.35/A,35/B) 41.Shri Maganbhai	с	1555		70.34													
	Vallabhbhai Desai (Sub Plot No.41/A,41/B, 40/B)	C C	1556 1557		71.16 70.44													
	42.Smt.Laxmiben Sukhabhai Ahir	C C	1520 1521		80.62 80.32													
	(Sub Plot No.118/A, 118/B,119/A,119/B)	C C	1522 1523		81.27 80.32													
	43.Shri Narayan Dashrath Santvani (Sub Plot No.98/1) Kantaben wd/o Thakorbhai Ranchhodbhai (Sub Plot No.98/B)	С	1535		240.12													
	44.Shri Chhaganbhai	С	1434		83.39													
	Govanbhai Smt.Jayaben Chhaganlal	C C	1435 1436		88.58 87.23													
	(Sub Plot No.58/A,58/B 59/A,59/B)	c	1430		87.61													
	45.Shri Chhotubhai Khimjibhai Solanki (Sub Plot No.103/B)	С	1478		77.77													
	46.Shri Sukhabhai Bhanabhai (Sub Plot No.64/A) 47.Smt.Rukhiben Bhanabhai	c c	1446 1467		69.91 91.80													
	Rathod (Sub Plot No.74/B)																	
	48.Smt.Mangiben Budhiyabhai Dalabhai Rathod (Sub Plot No.112/B)	С	1496		78.69													
	49.Shri Ishwarbhai Nartanbhai Desai (Sub Plot No.63/A)	С	1444		75.12													
	50.Shri Maganbhai Kalidas Smt.Bebiben Maganbhai (Sub Plot No.104/B)	С	1480		78.69													
	51.Shri Maganbhai Karshanbhai (Sub Plot No.40/A)	С	1554		71.16													
	52.Shri Manubhai Ratanji	С	1474		90.19													
	Mehta (Sub Plot No.102/A,102/B)	С	1475		89.78													
	53.Smt.Maniben Klaidas (Sub Plot No.39/B)	С	1553		70.23													
	54.Shri Ratilal Uttamram Dakoria (Sub Plot No.114/A,114/B)	C C	1512 1513		76.11 74.97													
	55.Smt.Benaben Bholabhai	С	1558		71.81													
	Ahri (Sub Plot No.42/A,42/B	C C	1559 1560		72.14 73.74													



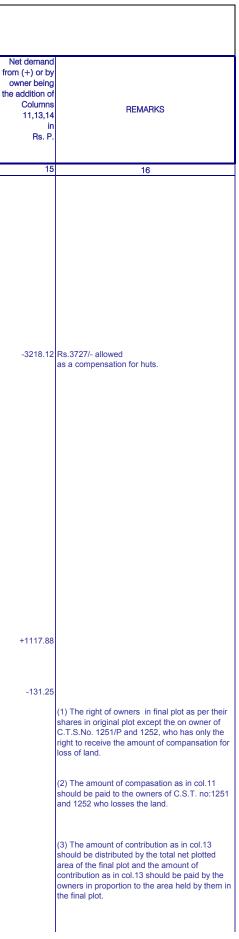
										(See	e Rule 21 &	35)	-KHATODAR					
			1		Origin	nal Plot			REDISTRI	BUTION AND	VALUATIO	N STATEME	NT	Contribution(Increment	Contribution	Addition to (+)	N
					Origii		N RUPEES			1110-		N RUPEES		+) compen		(Section 79) 50		fron
								1		Undev	reloped	Dev	eloped	sation(-)	Column 10(a)		from (-)	0
Case No.	NAME OF OWNER	Tenure	City/R Survey Number	Number	Area in sq.Mtr.	Without reference to value of Structures in Rs. P.	Inclusive of Structures in Rs.P.	Number	Area in sq.Mtr.	Without reference to value of Structures in Rs. P.	Inclusive of Structures in Rs. P.	Without reference to value of Structures in Rs. P.	Inclusive of Structures in Rs. P.	(section 80) Column 9(b) minus Column 6(b)	minus Column 9(a) in Rs. P.	12	Contribution to be made under other sections in Rs. P.	
1	2	3	3(a)	4	5	6(a)	6(b)	7	8	9(a)	9(b)	10(a)	10(b)	11	12	13	14	
	43/A,43/B)	Č	1561		72.89	0(4)	0(0)	,	, , , , , , , , , , , , , , , , , , ,	0(0)	-(-)							
	56.Smt.Dubhiben	с	1469		90.80													
	Ranchhodbhai (Sub Plot No.75/B) 57.Shri Dalpatbhai Gopalbhai	С	1409		85.32													
	Patel (Sub Plot No.56/A) 58.Smt.Deviben Dahyabhai	С	1552		70.84													
	Ahri (Sub Plot No.39/A) 59.Shri Manchharam Parbhubhai Devkar	С	1487		77.77													
	(Sub Plot No.108/A) 60.Shri Punamchand Jayantilal	С	1453		75.36													
	(Sub Plot No.67/B) 61.Smt.Somiben Somabhai Rathod	С	1441		80.95													
	(Sub Plot No.61/B) 62.Shri Pravinchandra Ramubhai	С	1448		63.11													
	(Sub Plot No.65/A) 63.Paliben Harilal her self	С	1481		78.69													
	& as a g/o minor Kantilal Harilal & Chandrakant Harilal	С	1482		77.77													
	(Sub Plot No.105/A,105/B) Smt.Kantaben wd/o	С	1/1 1537		59.71													
	Thakorbhai Ranchhodji	С	1538		61.38													
		C C	1539 1568		61.62 79.01													
		С	1569		78.73													
		С	1528		85.21													
		C C	1529 1431		86.21 86.75													
		С	1432		83.38													
		C C	1433 1440		87.97 80.64													
		c	1440		79.47													
		С	1443		78.80													
		C C	1445 1447		73.31 68.80													
		c	1447		64.50													
		С	1451		67.72													
		С	1454		77.45													
		C C	1458 1468		86.70 90.74													
		С	1534		89.01													
		С	1479		77.77													
		C C	1484 1485		78.69 78.69													
		c	1485		77.77													
		С	1488		78.69													
		С	1489		78.69													
		C C	1490 1495		77.77 77.77													
		c	1514		77.40													
		С	1515		77.14													
		C C	1516 1517		78.69 78.41													
		c	1524		81.91													
		С	1525		81.91													
		С	1526		82.56													
		C C	1529 1530		82.87 83.85													
		С	1531		82.87													
		С	1532		302.33													
		C C	1511		577.50 738.13													
		C	1508 1509		323.30													
		С	1505		334.89													
		С	1506		334.89		1	1	1	1	1	1	1	1	1	1	1	1




							FI	NAL TO	WN PLANNIN	(See	Rule 21 & 3	5)		A)					
					Origin	al Plot VALUE IN	DUDEEO		-		l plot			Contribution(+) compen	Increment (section 78)	Contribution (Section 79) 50	Addition to (+) or deduction	Net demand from (+) or by	
						VALUE IN	RUPEES			Undev		RUPEES	eloped	sation(-)	Column 10(a)	% of Column	from (-)	owner being	
0.	⁹ NAME OF OWNER	Tenure	City/R Survey Number	Number	Area in sq.Mtr.	Without reference to value of Structures in Rs. P.	Inclusive of Structures in Rs.P.	Number	Area in sq.Mtr.	Without reference to value of Structures in Rs. P.	Inclusive of Structures in Rs. P.	Without reference to value of Structures in Rs. P.	Inclusive of Structures in Rs. P.	(section 80) Column 9(b) minus Column 6(b)	minus Column 9(a) in Rs. P.	12	Contribution to be made under other sections in Rs. P.	the addition of Columns 11,13,14 in Rs. P.	REMARKS
	2	3 C	3(a) 1507	4 i.e	5 360.64 35523.33 35523.00	6(a)	6(b)	7	8	9(a)	9(b)	10(a)	10(b)	11	12	13	14	15	16
J	Smt.Vasumatiben D/o Ratanjibhai Jivani	Ag Ag	47/1 1073 1074	36	53.12 9332.26 9385.38 i.e. 9385.00	70387.50	70387.50 +200 70587.50	120 47 355 53 197 (B)	1649 1953 1104 1199 <u>819</u> 6724	12367.50 19530.00 6624.00 9592.00 16380.00 64493.50	64493.50	24322.75 29783.25 15180 17085.75 21498.75 107870.50	107870.50	-6094	43377.00	21688.50	-	+15594.50	Rs.200.00 allowed as a compensation for a structure
9	Smt.Ruxmaniben D/o Dahyabhai Jogibhai	Ag	47/2 1075	37	9928.00	74460	74460	110	7622	57165	57165	112424.50	112424.50	-17295	55259.50	27629.75	-	+10334.75	
51	Smt.Begam Samsunisha Begam Navabnit Saiyad Alamkhan Agricultural Tenant : Somabhai Kanjibhai	Ag Ag	65/P 1079 1077	38/A +38/B i.e.	19121.62 7222.99 26344.61 26345.00	200770.50 70424.25 271194.75	271194.75	84	19594	205737	205737	289011.50	289011.50	-65457.75	83274.50	41637.25	-	-23820.50	Ownership rights of the agriculturalist tenant vis-a-vis of the land lord shall be as per the decisions under the Tenancy and agricultural lands Act.
52	 (Shri Pitambar Devchand) 1. Kashiben wd/0 Pitamber Devchand 2. Babubhai Pitambar 3. Harishbhai Pitambar 4. Rajendrabhai Pitambar 5. Dhansukhbhai Pitambar 6. Ratanbhai Devchand 7. Sakarlal Devchandbhai 8. Maniben wd/o Ganeshbhai Devchand 9. Natvarlal Ganeshbhai 10. Ishwarbhai Ganeshbhai 11. Vasantbhai Ganeshbhai 12. Thakorbhai Ganeshbhai 13. Navinchandra Ganeshbhai 14. Savitaben Geneshbhai 	Ag Ag Ag	50,51,52 1076 1100 1101 52/P 1082	39/A + 39/B	GT 35853.00 11565.94 18520.11 5162.44 35248.4 604.65	352480 5142.50 357622.50		108 (T.B.P.)	26668	266680	266680	406687	406687	-92784.50	140007	70003.5	-	-22781	 Rights of owners in final plot, as per their shares in original plot. Rs.1842/- allowed as a compensation for trees,boring and pumping room.
	 Shri Vallabhdas Dahyabhai Smt.Lalitaben Uttamram Shri Dayaram Madhubhai Chauhan Smt.Jamnaben Ranchhoddas Chauhan Shri Ranchhoddas Gordhandas Chauhan Shri Gangaram Morarbhai Randeria Smt.Urmilaben Chimanlal Randerial Shri Chimanlal Morarbhai Randeria Shri Chimanlal Morarbhai Randeria Shri Vanmalidas Gangaram Chauhan Shri Vanmalidas Gangaram Chauhan Shri Jethabhai Nagindas Chauhan Shri Dahyabhai Vanmalidas Chauhan Smt.Ruxmaniben Kalyandas Chauhan Smt.Jemnaben Bhikhabhai Chauhan 	0 00000000 00 000000000 00	48/P 1102 1103 1104 1105 1106 1107 1108 1109 1110 1111 1112 To 1114 1115 To 1114 1115 To 1117 1118 1119 1120 1121 1122 1123 1124 1125 1126 1127 1128	40	GT 12136.00 57.95 57.95 115.90 115.90 115.90 115.90 173.85 173.85 115.90 115.90 115.90 57.95 57.95 69.54 69.54	97088	97088 300 97388		8753	70024	70024	133483.25	133483.25	-27364	63459.25	31729.63	-		 The amount of contribution in respect of col.No.11 for getting the additional land admesuring 0.45 sq.mt. at a rate Rs.8.00 per sq.mt. should be paid to the owner of CTS No.1126 and the amount of compensation for loss of land admeasuring 5.95 sq.mt.at a rate of Rs.8.00 per sq.mt. should be paid to the owner of CTS No.1125 and the remaining amount should be adjusted with the Col.No.13 and the amount remain to be received should be paid by all the owners in proportion to the area held by the in the final plot (2) Land of city S. No.1125 affected by road proposal hence sub plot (52.00 sq.mt.) is proposed in the land of above F.P.is shown on on scheme plan No.3 and allotted to its owner. (3) Land of CTS No1126

						FINAL TO	WN PLANNI	NG SCHEME			-KHATODAR	A)					
Ase NAME OF OWNER Number Numbe																	
REDISTRIBUTION AND VALUATION STATEMENT Area in is of it. Number Value of is of it. Number Value of is of it. Number Value of is of it. Number Area in is no reference to value of Structures in is no reference to value of Structures in in reference to value of S																	
Image: Name of our point of the section of the sectin of the section of the section of the section of the sec																	
								Undev	veloped	Dev	eloped						
		City/P Suprov			Without			Without		Without	Inclusive of			12			
	Tenure				reference to				Inclusive of								
			T G T I D O T	sq.Mtr.		Structures	sq.Mtr.				Rs. P.					in	
						IN HS.P.									Rs. P.	Rs. P.	
Image: Normal Structures in Rs. P. Structures in Rs. P.<																	
Image: Approximate of the state of the s																	
IS.Smt.Vijkorben C 1129 affected by road Gordhandas Chauhan C 1130 139.08 139.08 affected by road Bhikhabhai Chauhan To To To affected by road																	
16.Shri Amrutlal C 1131 Bhikhabhai Chauhan To																	
	С	1133		208.62													of above F.P. as shown
17.Shri Balvantrai	С	1134		69.54													on plan No.3 and
Sundarlal Dhamanwala	~	1105		00.54													allotted to its owner
18.Shri Kantilal Sunderlal Dhamanwala	С	1135		69.54													4-Rs.300.00 allowed as a compensation for
19.Shri Shambhulal	С	1136		69.54													hut.
Thakorlal																	
20.Shri Hiralal	С	1137		69.54													
Nagindas Chimna 21.Shri (Madanlal Mohanlal	с	1138		69.54													
Chevliwala)	Ŭ			00.04													
Lalitaben Kantilal	-																
22.Smt.Lilaben Khushaldas 23.Shri Hiralal Govindram	C C	1139 1140		68.62													
llavwala	C C	1140		139.08													
24.Shri Ishwarlal Laxmanbhai	С	1142															
05.0mt)///	_	1143		139.08													
25.Smt.Vilashmatiben Ramanlal Chauhan	С	1144		69.54													
26.Shri Hiralal	С	1145		69.54													
Dahyabhai Jariwala																	
27.Shri Arvindlal	С	1146		69.54													
Krishnalal Mashruwala 28.Shri Ramalal Morarbhai	С	1147		139.08													
Randeria	Ŭ	1148		100100													
29.New Holder :-																	
Kashiben Maganbhai Bhagwandas Chauhan	С	1149		69.54													
30.Shri Vanmalidas	С	1150		139.08													
Gangaram Chauhan		1151															
31.Smt.Manekben Makanbhai	С	1152															
		To 1154		208.62													
32.Shri Gangaram	С	1155		200.02													
Makanbhai		То															
33.Shri Thakordas Nagindas	с	1156 1157		139.08 68.62													
34.New Holder :-	C	1157		00.02													
Smt.Parvatiben	С	1158		69.54													
Jivanbhai																	
Shri Dalpatbhai Jivanbhai Shri Natvarbhai Jivanbhai																	
Shri Rameshbhai																	
Jivanbhai																	
Smt.Dhangauri Jivanbhai	~	4450		00.00													
35.Shri Parbhubhai Thakordas Devaji	С	1159		68.62													
36.Shri Harilal	С	1160															
Jamiyatram Chevli	-	To															
37.Shri Jetendra	C C	1162 1163		208.62													
Keshavlal Jariwala	C C	То															
		1165		208.62													
38.Shri Dhansukhlal	С	1167															
Atmaram Nanavati		To 1169		128.25													
39.Smt.Laxmiben Ganesh	С	1170		52.06													
Naydu																	
40.Shri Satyanarayan Guruprasad Joshi	С	1171		52.06													
41.Shri Pambudha	С	1172		52.06													
Shivdayal Mishra																	
42.Shri Dhansukhlal	С	1173		52.06													
T.Panwala 43.Smt.Urmilaben	с	1174															
Dhansukhlal	C C	1174		103.43													
44.Shri Hiralal Bhukhandas	С	1176															
45 Omt Obughilation	~	1177		103.43													
45.Smt.Shushilaben Champaklal	С	1178 1179		103.43													
onampanai	1	1119	1	103.43		i I	I	1	1	l i i i i i i i i i i i i i i i i i i i	L	I	1	1	I I		l i i i i i i i i i i i i i i i i i i i


							F		WN PLANNIN REDISTRIB	G SCHEME (See	e Rule 21 &	35)		A)				
					Origir	al Plot	N RUPEES			FIN/				Contribution(+) compen	Increment	Contribution (Section 79) 50	Addition to (+) or deduction	N fror
						VALUE II	N RUPEES			Undev	value ii reloped	N RUPEES Dev	eloped	sation(-)	Column 10(a)		from (-)	0
Case No.	NAME OF OWNER	Tenure	City/R Survey Number	Number	Area in sq.Mtr.	Without reference to value of Structures in Rs. P.	Inclusive of Structures in Rs.P.	Number	Area in sq.Mtr.	Without reference to value of Structures in Rs. P.	Inclusive of Structures in Rs. P.	Without reference to value of Structures in Rs. P.	Inclusive of Structures in Rs. P.	(section 80) Column 9(b) minus Column 6(b)	minus Column 9(a) in Rs. P.		Contribution to be made under other sections in Rs. P.	the
1	2	3	3(a)	4	5	6(a)	6(b)	7	8	9(a)	9(b)	10(a)	10(b)	11	12	13	14	
	46.Shri Bhagvandas Sakarlal	С	1180		52.06													
	47.Shri Dhanjibhai	С	1181		52.06													
	Dahyabhai Patel 48.Shri Manchharam	с	1182		52.06													
	Narandas Mistry																	
	49.Shri Navinbhai Balubhai 50.Shri Nagindas Balubhai	C C	1183 1184		51.37 51.37													
	51.Shri Vinodchandra	C	1185		52.06													
	Jaykishandas Mistry 52.Shri Ishwarlal	С	1166		846.81													
	Chhotubhai Mistry																	
	53.Onwers of Sr.No.1 to 52 as above.	С	1186		6162.72 12136.19													
	10 02 03 00000.			i.e.	12136.00													
54					G.T.													
	Shri Amrutlal Dahyabhai		49/P		3139.00				2303	18424	18424	32817.75	32817.75	-10415	14393.75	7196.88	3 -	
	Tapali	C C	1187 1188		208.03 183.91		3727 28239	(H)										
		С	1189		73.36		20200											
		C C	1190 1191		73.36 73.36													
		c	1191		73.36													
		С	1193		73.36													
		C C	1194 1195		73.36 73.36													
		С	1195		158.79													
		C C	1196 1197		73.36 73.36													
		С	1198		73.36													
		C C	1199 1200		73.36 73.36													
		С	1201		73.36													
		C C	1202 1203		73.36 73.36													
		С	1204		73.36													
		C C	1205 1206		73.36 141.91													
		С	1207		54.27													
		С	1208		1217.86 3138.53													
				i.e.	3139.00													
55	Shri Bansilal Murlidhar	С	49/P															
			1209	42	2451.00	19608	19608	124	1863	14904	14904	26547.75	26547.75	-4704	11643.75	5821.88	3 -	
			To 1218															
56			49/P	43	GT: 2539.00	20312	20312	125	1814	14512	14512	25849.50	25849.50	-5800	11337.50	5668.75	-	
	1. Shri Bhagubhai Zinabhai	С	1219		24.85													
	 Mohanbhai Sukhabhai Kachrabhai Budhabhai 	C C	1220 1221		24.85 24.85													
	4. Shri Valimohmad	С	1222		49.70													
	Abdulkarim 5. Shri Manilal Chhitlabhai	C C	1123 1224		24.85 24.85													
	6. Shri Chhotabhai Lallubhai	С	1225		24.85													
	 Shri Chhaganbhai Lallubhai 	С	1226		24.85													
	8. Kanchanbhai Lallubhai	С	1227		24.85													
	9. Somabhai Lallubhai 10 Bai Shanti Kanjibhai	C C	1228		24.85													
	10.Bai Shanti Kanjibhai Ravjibhai	-	1229		24.85													
	11.Smt.Revaben Becharbhai	С	1230		24.85													
	12.Shri Kacharabhai Zinabhai	С	1231		21.30													
	13.Shri Dhirubhai Ramubhai	С	1232		24.85													
	14.Smt.LaxmibenRamchandra 15.Smt.Dudhiben wd/o	C C	1233 1234		24.85 24.85													
	Mangabhai Zinabhai	-																
	16.Smt.Maniben Lallubhai	С	1235		24.85													
1	17.Shri Bhagubhai	С	1236		24.85													




							F	INAL TO			e Rule 21 &	35)	A-KHATODAR	A)				
					Origir	nal Plot			REDIOTRID		AL PLOT			Contribution(Increment	Contribution	Addition to (+)	N
						VALUE IN	N RUPEES					N RUPEES		+) compen	(section 78)	(Section 79) 50		from
											reloped		reloped	sation(-) (section 80)	minus Column	% of Column 12	from (-) Contribution to	ov the
Case No.	NAME OF OWNER	Tenure	City/R Survey Number	Number	Area in sq.Mtr.	Without reference to value of Structures in	Inclusive of Structures in Rs.P.	Number	Area in sq.Mtr.	Without reference to value of Structures in	Inclusive of Structures in	Without reference to value of Structures in	Inclusive of Structures in Rs. P.	Column 9(b) minus Column 6(b)	9(a)		be made under other sections in	
						Rs. P.				Rs. P.	Rs. P.	Rs. P.					Rs. P.	
1	2	3	3(a)	4	5	6(a)	6(b)	7	8	9(a)	9(b)	10(a)	10(b)	11	12	13	14	
_	Chhaganbhai						- (-)			- (-7								
	18.Shri Bhikhabhai Dahyabhai	С	1237		24.85													
	19.Shri Ratilal Somabhai	С	1238		24.85													
	20.Shri Chhotubhai Dahyabhai	С	1239		24.85													
	21.Shri Vestabhai Dahyabhai	С	1240		24.85													
	22.Smt.Dubhiben Dahyabhai 23.Shri Bhangabhai	C C	1241 1242		26.05 26.05													
	Bhanabhai	Ŭ	1242		20.03													
	24.Shri Chandubhai Bhanabhai	С	1243		26.05													
	25.Smt.Fatmabibi Ismail	С	1244		26.05													
	26.Shri Bhagubhai	С	1245		26.05													
	Kachrabhai 27.Shri Jayantilal	С	1247		1696.27													
	Nanubhai Panwala		То															
	28.Onwers from Sr.No.1 to 27	С	1252 1246		169.22													
	as above.				2538.89													
				i.e.	2539.00													
57					G.T.													
	1.Shri Manchharam Chunilal	С	49/P 1253	44	4251.00 439.04	34008	34008	126	3218	25744	25744	45856.50	45856.50	-8264	20112.50	10056.25	5 -	
	1.5htt Manchharam Chunnai	c	1253	44	1208.79													
	2. New Holder :-	0	4055															
	Surat Modhvanik Sarvjanik Turst	С	1255 To															
			1269		2602.89													
				i.e.	4250.72 4251.00													
58			1/2	45	G.T. 20873	177420.50	177420.50	127	14572	123862	123862	229509	229509					
	1. Shri Chhaganbhai	С	1270		136.37			128	4366	37111	37111							
	Valajibhai 2. Shri Maganbhai Valajibhai	C C	1271 1272		146.95				- 18938	- 160973	- 160973	300456.5	300456.5					
		С	1273						10000	100070	100070	000400.0	000400.0					
	Shri Nagindas Valajibhai	C C	1274 1275		143.45													
		c	1275															
	4. Smt.Kamuben w/o	С	1277		71.06													
	Manilal Vesta 5. Smt. Sukhiben	C C	1278 1279		71.06													
	Lallubhai Nayka																	
	 Smt. Ambaben w/o Balubhai Dhediabhai 	С	1280		71.06													
	7. Shri Kikubhai Chhotubhai	С	1281		212.59													
	Shri Thakorbhai Chhotubhai	C C	1282 1283															
	8. Smt. Rukhiben Fakirbhai	c	1284		76.01													
	Shri Ishwarlal Fakirbhai 9. Bai Laxmiben wd/o	с	1285		71.06													
	Ambalal Limbaji	C	1200		71.00													
	Shri Kantilal Ambalal																	
	Shri Bhimral Ambalal Shri Dinkarrao Ambalal																	
	10.Shri Bhikhabhai	С	1286		71.06													
	Bhudiabhai 11.Bai Laliben D/o	С	1287		71.06													
	Chandulal Zinabhai																	
	12.Shri Bhanabhai Chhanabhai	С	1288		142.13													
	13.Shri Mangabhai Somabhai	С	1289		146.17													
		С	1290															
	14.Shri Ballubhai Mangubhai	C C	1291 1292		134.63													
	15.Shri Balubhai Somabhai	c	1293		150.42													
	Shri Thakorbhai Somabhai		To 1295															
	Somabhai Shri Pravinbhai Somabhai		1290															
	16.Shri Chhotubhai	С	1296		628.84													




							F	INAL TO		(See	e Rule 21 &	35)	-KHATODAR	A)				
			1	1	Orlain	al Diat			REDISTRIE	BUTION AND	VALUATIO	N STATEME	NT	Opphilesting(In case of cash	Operatella etian		
					Origin	al Plot	N RUPEES			FINA		N RUPEES		Contribution(+) compen	Increment (section 78)	Contribution (Section 79) 50	Addition to (+) or deduction	froi
						VALUE II	NHOFEES			Lindev	reloped		eloped	sation(-)	Column 10(a)			0
Case No.	NAME OF OWNER	Tenure	City/R Survey Number	Number	Area in sq.Mtr.	Without reference to value of Structures in Rs. P.	Inclusive of Structures in Rs.P.	Number	Area in sq.Mtr.	Without reference to value of Structures in Rs. P.	Inclusive of Structures in Rs. P.	Without reference to value of Structures in Rs. P.	Inclusive of Structures in Rs. P.	(section 80) Column 9(b) minus Column 6(b)	minus Column 9(a) in Rs. P.	12	Contribution to be made under other sections in Rs. P.	r
1	2	3	3(a)	4	5	6(a)	6(b)	7	8	9(a)	9(b)	10(a)	10(b)	11	12	13	14	
	-	5	1300		5	0(a)	0(0)		0		0(0)	10(a)	10(0)		12	10	14	
	17.New Holder :-																	
	Smt.Ambaben Amrutbhai	С	1301		68.81													
	 New Holder :- Smt. Manuben 	С	1302		64.53													
	Shanakrbhai	Ŭ	1302		04.00													
	19.Ziniben Chhotubhai	С	1303		40.82													
	20.Smt. Rukhiben Bhanabhai	С	1304		53.65													
	21.Smt. Jiniben Chhotubhai	С	1305		63.75													
	22.Shri Mansukhbhai Naranbhai	С	1306 To		142.12													
	Naranbilai		1308															
	23.Shri Kanchanbhai	С	1309		71.06													
	Mansukhbhai																	
	24.Shri Devchandbhai	С	1310		71.06													
	Mansukhbhai 25.Shri Mansukhbhai	С	1311		71.06													
	Naranbhai	U	1311		71.06													
	26.Bai Taraben w/o Adhaprasad Muneshwar	С	1312		71.06													
	Tivari 27 Obri Kaniibbai Maiirbai	0	1010		110.10													
	27.Shri Kanjibhai Vajirbhai	C C	1313 1314		142.12													
	28.Shri Durlabhbhai Rambhai	С	1315		213.19													
	29.Shri Bachubhai Zinabhai	С	1316		71.06													
	30.Shri Kashiram Gulabsing 31.Shri Balubhai Hirabhai	C C	1317 1318		71.06 71.06													
		c	1318		71.00													
	32.Shri chimanbhai Hirabhai	č	1320		71.06													
	33.Shri Hirabhai Sukarbhai	С	1321		71.06													
	34.ShriBudhiabhai Somabhai	С	1322		71.06													
	35.Shri Kantiram Uttamram	С	1323		71.06													
	Patel 36.Shri Mohanbhai Babubhai	С	1324 To		142.12													
			1326															
	37.Shri Dhirubhai Ravjibhai himself & as a g/o minor Rameshchandra	C C	1327 1328		71.07													
	Dhirubhai	Ŭ	1020															
	38.Shri Chhaganbhai Vestabhai	С	1329		213.19													
	39.ShriDhediabhai Nathubhai 40.Shri Narottambhai Dajibhai	C C	1330 1331		71.06 71.06													
	41.Shri Nagarbhai Dajibhai	С	1332		142.13													
	42.Shri Manilal Nathubhai	С	1333		142.13													
	Shri Kikubhai Manilal Shri Balubhai Manilal 43.Shri Bhanabhai	C C	1334 1335		71.06													
	Sharadbhai	Ŭ	1000		71.00													
	44.Shri Chhotubhai Maganbhai	С	1336		142.13													
	45.Shri Chhotubhai	С	1337		71.06													
	Durlabhbhai 46.Smt.Jiviben Balubhai	с	1338		142.12													
	TO. OHILOWIDEN DAIUDIIAI	U U	То		142.12													
			1340															
	47.Shri Mangabhai	С	1341		80.08													
	Chhanabhai	~	10.10															
	48.Bai Jaswantiben w/o	С	1342		71.53													
	Nanabhai 49.Shri Gokalbhai Ramjibhai	С	1343 To		296.86													
			1347															
	50.Shri Chhotubhai	С	1348		216.92													
	Morarbhai Rathod 51.Shri Chhaganbhai Nedhjibhai	C C	1349 1350 To		207.59 287.81													
	52.Shri Govindbhai Chhanabhai & minor Harishbhai Govindbhai	С	1352 1353		73.86													



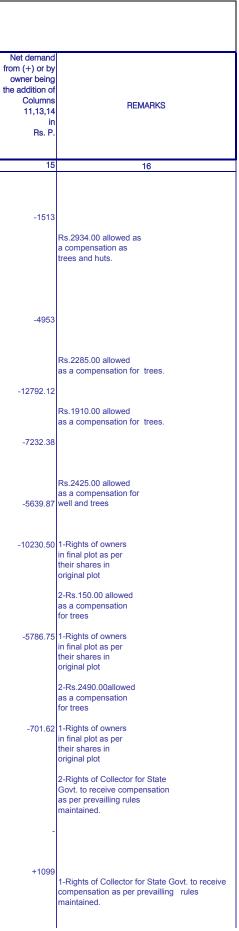
							F	INAL TO			e Rule 21 &	35)		(A)				
	1	-	1	1	Origin	al Diat			REDISTRI	BUTION AND	VALUATIO	N STATEME	ENT	Contribution(Increment	Contribution	Addition to (1)	L N
					Ongir	nal Plot	N RUPEES			FIINA		N RUPEES		Contribution(+) compen	Increment (section 78)	Contribution (Section 79) 50	Addition to (+) or deduction	fron
						WILCEN		1		Undev	reloped		reloped	sation(-)		% of Column	from (-)	0\
Case No.	NAME OF OWNER	Tenure	City/R Survey Number	Number	Area in sq.Mtr.	Without reference to value of Structures in Rs. P.	Inclusive of Structures in Rs.P.	Number	Area in sq.Mtr.	Without reference to value of Structures in Rs. P.	Inclusive of Structures in Rs. P.	Without reference to value of Structures in Rs. P.	Inclusive of Structures in Rs. P.	(section 80) Column 9(b) minus Column 6(b)	minus Column 9(a) in Rs. P.	12	Contribution to be made under other sections in Rs. P.	r
1	2	3	3(a)	4	5	6(a)	6(b)	7	8	9(a)	9(b)	10(a)	10(b)	11	12	13	14	
	53.Shri Ranchoodbhai	C	1354		69.97	- (-7	- (-/		-	- (-7								
	Mervanbhai 54.Smt.Vestiben Ravjibhai	С	1355		85.52													
	54.5ml. vestiben Ravjibnar	C	1356		65.52													
	55.Shri Somabhai Vithalbhai	С	1357		127.37													
	50 Obri I Usebbei Mensebbei	С	1358		74.00													
	56.Shri Ukabhai Morarbhai 57.Shri Hiralal Raghubhai	C C	1359 1360		71.06 71.06													
		C	1361															
	58.Shri Hiralal Raghubhai	С	1362		142.12													
	59.Shri Kantilal Sukhabhai 60.Shri Maganbhai Ravjibhai	C C	1363 1364		142.13 71.06													
	61.Shri Nanubhai Madhubhai	c	1365		142.12													
		С	1366															
	62.Bai Dhanuben wd/o Dahyabhai Morarbhai Manuben Dahyabhai	С	1367		71.06													
	Babiben Dahyabhai 63.Smt.Bhikhiben Budhiabhai Shri Mohanbhai	С	1368		71.06													
	Budhiabhai 64.Bai Laxmiben wd/o Naranbhai Kunverji	С	1369		71.06													
	65.Bai Suganben & Chandanben w/o	С	1370		71.06													
	Ramanevji Ramparekh 66.Shri Zinabhai Haribhai Shri Bhanabhai Zinabhai	С	1371		71.06													
	67.Shri Chhaganbhai	С	1372		142.13													
	Rambhai 68.Shri Khandubhai Ratanji patel	С	1373		71.06													
	Minor Jagdishbhai Kahndubhai																	
	69.Shri Vestabhai Mangabhai &Smt.Manuben Vestabhai	С	1374		71.06													
	70.Bai Laxmiben wd/o Babubhai Dhanjibhai Shri Vasantbhai	С	1375 To 1377		142.28													
	Chhanabhai Guardina of minor Shri Jayantkumar Babubhai Shri Ashokkumar Chhaganbhai Smt.Niruben Chhaganbhai Smt.Kusumben																	
	Chhaganbhai																	
	Smt. Ziniben wd/o Chhanabhai Dhanjibhai																	
	71.ShriDahyabhai Budhabhai 72.Shri Becharbhai	C C	1378 1379		71.08 71.08													
	Budhabhai 73.Shri Vallabhbhai Ravjibhai	С	1380		71.06													
	74.Shri Ramanbhai Chhotubhai	С	1381		71.06													
	75.Shri Ratilal Megjibhai	С	1382		71.06													
	 76.Shri Hasmukh Somabhai 2. Shri Dhansukh Somabhai 3. Shri Rameshbhai Somabhai 4. Shri Arvindbhai Somabhai 	С	1383 To 1385		213.50													
	77.Shankarbhai Chhipkabhai	С	1386 To		142.28													
	78.Shri Bhikhabhai	С	1388 1389		142.13													
	Parbhubhai 79.Shri Haribhai Parbhubhai 80.Shri Paragjibhai	C C	1390 1391		71.06 58.86													
	Parbhubhai 81.Bai Rukhsmaniben	С	1392		157.06													



							F	INAL TO	WN PLANNIN REDISTRIB	G SCHEME (See	e Rule 21 &	35)						
					Origir	nal Plot	N RUPEES			FIN/		N RUPEES		Contribution(+) compen	Increment (section 78)	Contribution (Section 79) 50	Addition to (+) or deduction	fro
						VALUE IN	N RUPEES	-		Undev	value II /eloped		eloped	sation(-)	Column 10(a)		from (-)	
Case No.	, NAME OF OWNER	Tenure	City/R Survey Number	Number	Area in sq.Mtr.	Without reference to value of Structures in Rs. P.	Inclusive of Structures in Rs.P.	Number	Area in sq.Mtr.	Without reference to value of Structures in Rs. P.	Inclusive of Structures in Rs. P.	Without reference to value of Structures in Rs. P.	Inclusive of Structures in Rs. P.	(section 80) Column 9(b) minus Column 6(b)	minus Column 9(a) in Rs. P.	12	Contribution to be made under other sections in Rs. P.	
1	2	3	3(a)	4	5	6(a)	6(b)	7	8	9(a)	9(b)	10(a)	10(b)	11	12	13	14	-
	Narayanbhai		То															
	82.Shri Gandabhai	С	1394 1395		137.62													
	Maganbhai	-	То															
			1397															
	83.Shri Zinabhai Dhanjibhai	С	1398 To		180.16													
			1400															
	84.Shri Chhotubhai	С	1401		198.26													
	Morarbhai Rathod	-	4.400															
	85.Shri Chunilal Revabhai 86.Shri Chhibabhai	C C	1402 1403		62.20 160.15													
	Bhagabhai	Ŭ	1400		100.10													
	87.1-Smt. Ambaben	С	1404		206.04													
	Dhanjibhai 2 Shri Braniiyanbhai		To 1407															
	2-Shri Pranjivanbhai Dhanjibhai		1407															
	88.1-Shri Dhanjibhai Dahyabhai 2-Shri Chhitubhai	С	1408		228.58													
	Dahyabhai 89. New Holder :-																	
	Shri Mithabhai	С	1409		64.53													
	Dahyabhai																	
	90.Shri Dhanjibhai	С	1410		133.13													
	Dahyabhai 91.Shri Hiralal Chhaganbhai	С	1411		65.31													
	92.Shri Bhanabhai Vestabhai	c	1412		361.53													
			То															
	93.1-Shri Bhikhabhai	с	1416 1417		360.06													
	Rambhai 2-Shri Natvarlal Bhikhabhai 3-Shri Manharlal	Ū	To 1422		300.00													
	Bhikhabhai 94.Bai Shantaben wd/o	С	1423		66.09													
	Ratilal Bhikha	-																
	95.Smt.Maniben Bhikhabhai 2-Shri Natvarlal Bhikhabhai 3-Shri Manharlal Bhikhabhai	С	1424		426.54													
	96.Owners of (Sr.No.85 to	С	1425		2634.24													
	95 as above)	_	10															
	97.Owners of(Sr.No.1 to 84 as above)	С	1976		6374.57													
	Shri Chhitubhai Dahyabhai			i.e.	20873.07 20873.00													
59	Smt.Taraben Alias : Bachuben Chimanlal Ambaben wd/o Somabhai Premabhai Maganbhai Madanbhai Kanchanlal & Natvarlal Somabhai	Ag	5/P 1584	46	156.00	1092	1092	131	150	1200	1200	2137.50	2137.50	+108	937.50	468.75		
60	1.Smt.Pushpaben D/o Bhimabhai Parbhubhai 2.Smt.Ichhaben wd/o Bhimabhai Parbhubhai 3.Protected Tenant :- Shri Jerambhai Kalidas	Ag	4/P 1585	47	1786.00	13395	13395	129	1492	11563	11563	19396	19396	-1832	? 7833	3916.50) -	
61	Shri Ratilal Dajibhai Bhuta		2/P															
1		Ag	1586 +	48/A	22173.74	254980.50		136	17269	19859.50	19859.50	306524.75	306524.75	-97107	107931.25	53965.68	-	
1		Ag	+ 1588/P	48/A/1	1071.60	21432												
1			+															
1	I	Ag	1587	48/A/2	920.19	18404		I	I	I	I	I	I	I	1	I	I	I.

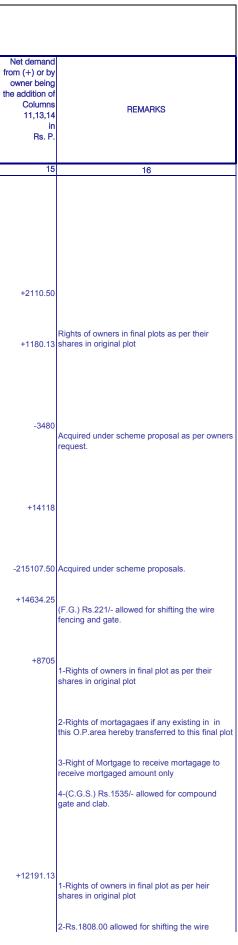


							F	INAL TO	WN PLANNIN REDISTRIB	G SCHEME (See UTION AND	Rule 21 & Control Rule 21 & Co	35)						
					Origir	nal Plot VALUE IN	N RUPEES			FINA		N RUPEES		Contribution(+) compen	Increment (section 78)	Contribution (Section 79) 50	Addition to (+) or deduction	fror
Case	NAME OF OWNER	Tenure	City/R Survey		Area in	Without reference to	Inclusive of		Area in	Undev Without reference to			eloped Inclusive of Structures in	sation(-) (section 80) Column 9(b)	Column 10(a) minus Column 9(a)		from (-) Contribution to be made under	ov the r
No.			Number	Number	sq.Mtr.	value of Structures in Rs. P.	Structures in Rs.P.	Number	sq.Mtr.	value of Structures in Rs. P.	Structures in Rs. P.	value of Structures in Rs. P.	Rs. P.	minus Column 6(b)	in Rs. P.		other sections in Rs. P.	
1	2	3	3(a)	4	5	6(a)	6(b)	7	8	9(a)	9(b)	10(a)	10(b)	11	12	13	14	
				i.e.	24165.53 24166.00	294825.50	294825.50 875.00 295700.50) (T)										
62	Shri Mansukhlal Harkishandas Modi	Ag	2/P 1588/P	48/B	209	4180	4180	97	168	2058	2058	3276	3276	-2122	1218	609	-	
63	Bai Shantaben wd/o	Ag	186.55 1094	49	853.87	9821		95	2812	32338		52725						
69 70	Maganlal Khandubhai	Ag Ag	To 1095 56 1087	+ 55	1816.68 5438.78			92	2129	19161		36725.25						
		Ay		+				+										
		Ag	188/2 1088	56 i.e.	10448.88 18558.31 18558.00	120163.50 199831.00	199831.00 2934 202765.00		8419 13360	96818.50 148317.50	148317.50	157856.25 247306.50		-54447.50	98989	49494.50	-	
64	Shri Jivanbhai Vithaldas	Ag	54/1 1096	50	9956	109516	228		5647 1748			91763.75 27531						
65	Smt.Harkorben D/o		53/1/P				111801	100	7395		78723		119294.50	-33078	40571.75	20285.88	-	
	Nathubhai Harilal & wf/o Ratilal Bajibhai	Ag	1098 1084	51/A + 51/B +	7195.28 1447.31	15917.00		103+ 133+	5224 797			87502 15740.75						
		Ag Ag	1085	51/C i.e.	387.97 9030.56 9031.00	3686.00 95080.50			465 6486		68833.50	7440.00 110682.75	110682.75	-28157	41849.25	20924.63	-	
66	Smt. Lalitaben D/o Nathubhai Haribhai &	Ag	53/1/P 1099	52/A+	8831.43	92725.50		106+	5878	61719		107273.50						
	wf/o Vitthaldas Narandas	Ag	1083	52/B i.e.	950.4 9781.83 9782.00	10450.00	103175.50 +2425.00	88	1135 7013	12485		18443.75 125717.25		-31396.50	51513.25	25756.63	-	
67/1	Shri Penubhai Parsottamdas Shri Natvarlal Penubhai Shri Vasudev Penubhai Shri Devidas Penubhai Shri Chandrakant Penubhai Shri Shivdas Penubhai	Ag	53/2/P 1080	53/A	11600.00	118900) 85) (T)	8452	86633	86633	131006	131006	-32417	44373	22186.50] -	
67/2	Smt.Maniben D/o Dhanjibhai Dutiabhai & Grammi Dahiben D/o Kikabhai Manabhai	Ag	<u>53/2/P</u> 1081	53/B	12919.00	103352	103352 2490 105842	(T)	9882	79056	79056	121054.50	121054.50	-26786	41998.50	20999.25	-	
68	New Holder :- Shri Ramanbhai Ravjibhai Shri Bachubhai Ravjibhai Shri Kanchanbhai Sukhabhai Shri Bipinchandra Sukhabhai	New	54/2 1086 1097	54/A+ 54/B i.e.		4075.50 24469.50	24469.50	94	1713	18843	18843	28692.75	28692.75	-5626.50	9849.75	4924.88	-	
69 70	O .P. NO : 55 and 56 marged	with O.P.	. NO: 49			-	-	-	-	-	-	-	-	-	-	-	-	
	Shri Comonial Berthukhai		100/4															
71	Shri Gamanlal Parbhubhai	New	188/1 1089 1092	57/A 57/B i.e.	1258.53 159.69 1418.22 1418.00	1600 15449	15449	138 (F)	1128	13536	13536	20586	20586	-2426	7050	3525		

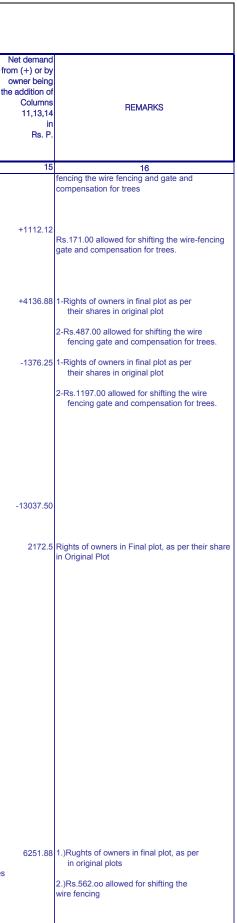


							F	INAL TO	WN PLANNIN	G SCHEME (See	Rule 21 & 3	35)		A)					
					Origi	nal Plot			REDISTRIB		VALUATION	STATEME	NT	Contribution(Increment	Contribution	Addition to (+)	Net demand	
							RUPEES				VALUE IN	RUPEES		+) compen	(section 78)	(Section 79) 50	or deduction	from (+) or by	
Case No.	NAME OF OWNER	Tenure	City/R Survey Number	Number	Area in sq.Mtr.	Without reference to value of Structures in Rs. P.	Inclusive of Structures in Rs.P.	Number	Area in sq.Mtr.	Undeve Without reference to value of Structures in Rs. P.	loped Inclusive of Structures in Rs. P.	Deve Without reference to value of Structures in Rs. P.	eloped Inclusive of Structures in Rs. P.	sation(-) (section 80) Column 9(b) minus Column 6(b)	Column 10(a) minus Column 9(a) in Rs. P.	% of Column 12	from (-) Contribution to be made under other sections in Rs. P.	owner being the addition of Columns 11,13,14 in Rs. P.	REMARKS
1	2	3	3(a)	4	5	6(a)	6(b)	7	8	9(a)	9(b)	10(a)	10(b)	11	12	13	14	15	16
	Shri Dahyabhai Navabbhai Shri Chhaganbhai Navabbhai Shri Naranbhai Navabbhai	Ag	189 1091 of Majura	58/A	1703	19158.75	19158.75 2130.00 21288.75		728 500	7280 5000 12280	12280	11830 8125 19955	19955	-9008.75	7675	3837.50	-	-5171.25	2-Rs.513/- allowed for shifting the wire fancing 1-Rights of owners in final plot as per their shares in original plot.
	Shri Mohsinbhai Abdulrahim Hajari Shri Haiderbhai Mohsinbhai Hajoori Shri Moisbhai Mohsinbhai Hajoori Shri Jajurbhai Mohsinbhai Hajoori	С	189/P 1090 of Majura	58/B	1796	19756	19756	139	1400	16800	16800	26250	26250	-2956	9450	4725	-	+1769	 2-Rs.2130/- allowed as a compensation for huts and cattleshed 1-Rights of owners in final plot as per their shares in original plot.
	Navrang Industrial Co.Op. Service Society Ltd. President :- Shri Kantilal Ishwarlal Gayal	С	37/P+ 190/P 293 To 367 of Khatodara	59/A/1	14960.00	187000	187000	150	13318	166475	166475	263030.50	263030.50	-20525	96555.50	48277.75	-	+27752.75	
	Shree Rang Industrial Co.Op Society Ltd. Chairman Shri Ratilal Uttamram Gonawala Secretary :- Shri Shashikant Himmatram member of Managing Committee :- Shri Bipinchandra Dahyabhai for C.T.S.No.379 to 386 and 394 to 402 other Encumberances :- Gujurat State Finances Co.Ahmedabad for Rs.889000/- Loan		36/2+ 37/2 369/B and 370 To 402 of Khatodara	54/A/2	6615.00	79380	79380) 148	5499	65988	95988	94857.75	94857.75	-13292	28869.75	14434.88	-	+1042.88	 The existing rights of O.P.No.59/A/4 F.P.No.149 through this final plot if any are maintained. Rights of mortagager and mortgaged if any existing in O.P.No.59/A/2 are here by transfer to the final plot No.148. Rights of Mortagages is to receive the remined Mortagaged amount only.
	Shri Navjivan Industrial Co. Op.Service Ltd. President :- Shri Venilal Nagindas Sukharamwala	С	37/P+ 191/P 215 To 292	59/A/3	14228.00	163622	163622	151	13117	150845.50	150845.50	219709.75	219709.75	-12776.50	68864.25	34432.12	-	+216556.62	
	New Holder :- The Surat Electric City Co.	с	369/A	59/A/4	125.00	1500	1500) 149	125	1500	1500	1906.25	1906.25	-	406.25	203.12	-	+203.12	The Existing rights if any through O.P.NO.59/A/2, F.P.NO.148 are maintained.
	The Surat Municipal Corporation	с	37/P 403	59/A/5	7436.00	89232	89232	. 147	6403	76836	76836	113653.25	113653.25	-12396	36817.25	18408.63	-	+6012.63	
	Pirojsha Hormasji Batiwala Homya Aroo Marchant Barjorji Jamshedji Bhamgaria Mani Faramroz Dada Chandji & others.	С	36/P+ 37/P 368/P	59/B/1	533.00	5330	5330) 142	527	6324	6324	9354.25	9354.25	+994	3030.25	1515.13	-	+2509.13	Rights of owners in final plot as per their shares in original plot
	New Holder :- Partners of Glamour Dying & Printing Works Firm 1.Shri Bipinchandra Gulabdas Shah 2.Smt.Pushpaben Keshavlal Shah 3.Shri Harishbhai Chhotalal Raskapoor 4.Shri Rajnikant Damodardas Gajjar 5.Shri Navinchandra Rangiladas Kapasiwala 6.Shri Rajnikant Balubhai Gotawala 7.Shri Premabhai	С	36/P+ 37/P 368/P 404/P	59/B/2	5216.00	62592	62592	2 143	5216	62592	62592	89976	89976	-	27384	13692	-	+13692	Rights of owners in final plot as per their shares in original plot Right of leaser & lessee shall be as per terns of lease deed.

							F	INAL TO	WN PLANNIN REDISTRIB	G SCHEME (See	Rule 21 & 3	35)		A)				
					Origir	nal Plot	N RUPEES			FINA		N RUPEES		Contribution(+) compen	Increment (section 78)	Contribution (Section 79) 50	Addition to (+) or deduction	N fror
						VALUE II	NOFEES	-		Undev			eloped	sation(-)	Column 10(a)	% of Column	from (-)	0
Case No.	NAME OF OWNER	Tenure	City/R Survey Number	Number	Area in sq.Mtr.	Without reference to value of Structures in Rs. P.	Inclusive of Structures in Rs.P.	Number	Area in sq.Mtr.	Without reference to value of Structures in Rs. P.	Inclusive of Structures in Rs. P.	Without reference to value of Structures in Rs. P.	Inclusive of Structures in Rs. P.	(section 80) Column 9(b) minus Column 6(b)	minus Column 9(a) in Rs. P.		Contribution to be made under other sections in Rs. P.	
1	2	3	3(a)	4	5	6(a)	6(b)	7	8	9(a)	9(b)	10(a)	10(b)	11	12	13	14	
	Gokalbhai Patel 8.Shri Dipak Niranjanlal Shishwarlal O.R. on lease to Surat Electric Co. 60 sq.mt. in CTS 368 Lease for First years from 1-3-76																	
74/3	Shri Mohmad husainbhai Ushmanbhai Shaikh	C C	36/2+ 37/2/P 368/P 404/P	59/B/3	346.50 457.50		9648	3 144	804	9648	9648	13869	13869	-	4221	2110.50	-	
					804.00													
74/4	1.Shri Pirojsha Hormasji Baliwala 2.Shri Hormay Aroo Marchant 3.Shri Barjorji Jamshedji Bhamgara 4.Shri Mani Faramrodada Chandji 5.Techimina Hormasji Baliwala	С	404/P	59/B/4	1562.00	17963	17963	81 83	561 844 1405	15455	15455	22831.25	22831.25	-2508	7376.25	3688.13	-	
74/5	Shri Dabarsha Kekhsara Adajania	С	36/P 405	59/B/5	348.00	3480	-	-	-	-	-	-	-	-3480	-	-	-	
75	Shri Dabarsha Kekhsara Adajania	С	36/1+ 37/1/P 213	59/C	5413.75	70382	2 70382	. 157	5408	70304	70304	98696	98698	-78	28392	14196	i -	
76	The Surat Municipal Corporation	C C	36/P * 37/P 406 407	60 i.e.	3942.88 <u>14761.91</u> 18704.79 18705.00	215107.50	215107.50	-	-	-	-	-	-	-215107.50	-	-	-	-
76	Minor Rameshchandra Mohanlal Tagariwala Guardian Bai Dhangauri wd/of Mohanlal Tagariwala	С	191 Majura 37/1/P <u>Khatodara</u> 214	61	4154.00	64387	64387 221 64608		4146	64263	64263	94321.50	94321.50	-345	30058.50	15029.25	-	
77	 Shri Champaklal Shri Maganlal Shri Mansukhlal Shri Balvantrai Maganlal New Holder :- Shri Bharatkumar Ishwarlal Maganlal Shri Bharatkumar Ishwarlal Shri Dhirajkumar Ishwarlal Shri Mansukhlal Maganlal as a G/o minors :- Indravadan Ishwarlal Chandrakant Ishwarlal Rish Ishwralal Smt. Kailashben D/o Ishwarlal Maganlal Smt. Kailashben D/o Ishwartal Maganlal Encumberances :- The Gujarat State Financial Corporation, Ahmedabad 	С	191/1/P Majura 37/3/P Khatodara 211	62	3338.00	53408	5340 <u>8</u> 1535 54943		3328	53248	53248	74048	74048	-1695	20800	10400	-	
79	1.Shri Maganlal Nichhabhai New Holder :- 2.Shri Yusufbhai Moizbhai Bastawalal 3.Shri Abbasbhai Moizbhai Bastawala		38/P plot-2 Khatodara 210	63	7508.00	116374	116374 1808 118182		7193	111491.50	111491.50	149254.75	149254.75	-6690.50	37763.25	18881.63	-	



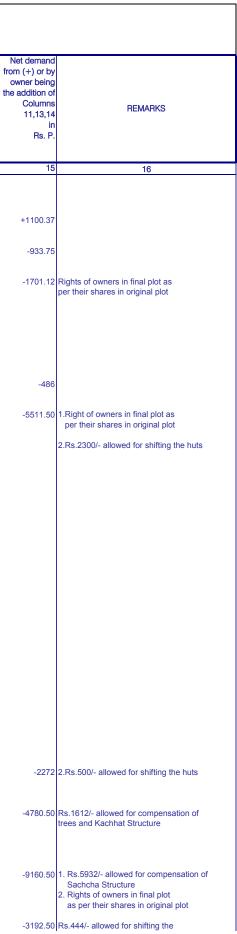
							F	INAL TO		(See	SURAT NO. Rule 21 & 3 VALUATION	35)		A)				
					Origir	nal Plot			REDISTRID		AL PLOT	N STATEIVIE		Contribution(Increment	Contribution	Addition to (+)	N
						VALUE IN	NRUPEES					N RUPEES		+) compen	(section 78)	(Section 79) 50		from
Case No.	NAME OF OWNER	Tenure	City/R Survey Number	Number	Area in sq.Mtr.	Without reference to value of Structures in Rs. P.	Inclusive of Structures in Rs.P.	Number	Area in sq.Mtr.	Undev Without reference to value of Structures in Rs. P.	eloped Inclusive of Structures in Rs. P.	United Structures in Rs. P.	eloped Inclusive of Structures in Rs. P.	sation(-) (section 80) Column 9(b) minus Column 6(b)	Column 10(a) minus Column 9(a) in Rs. P.	12	from (-) Contribution to be made under other sections in Rs. P.	o' the
1	2	3	3(a)	4	5	6(a)	6(b)	7	8	9(a)	9(b)	10(a)	10(b)	11	12	13	14	
	 Shri Jenabhai wd/o Moizbhai 																	
80	1.Krishnalal Manchharam 2.Bhogilal Krishnaram 3.Shri Sanmukhlal Krishnaram	С	38/P 209	64	503.00	8048	8048 171 8219		501	8016	8016	10646.25	10646.25	-203	2630.25	1325.12	2 -	
81	1.Shri Krishnalal Maganlal 2.Shri Kanchanlal Maganlal Jariwala (Plot No.3)	с	38/P plot-3 Khatodara 208	65	2086.00	32333	32333 487 32820		2039	31604.50	31604.50	42309.25	42309.25	-1215.50	10704.75	5352.38	3 -	
82	1.Shri Gumanlal alis Manchharam Jamnadas 2.Shri Shantilal Manchharam 3.Shri Navinchandra Manchharam 4.Shri Balvantram Manchharam (Plot No.4)	С	38/P plot-4 Khato -dara 207	66 i.e.	2086.29 2087.00	32333	32333 1197 (FGT) - 33530		1774	27497	27497	36810.5	36810.5	-6033	9313.5	4656.7	5 -	
83 & 84	Government of Gujarat Vahivatkarta :- Shri executive Engineer, Surat Canal Division, Surat	DD DD	<u>35/P.34</u> 205 <u>35/P</u> 408	67/A + 68 + 67/B 67/B	1999.00 9921.23 - i.e.11950.0 11950.00 2192.00	23988 39804 15337 - 79129	23988 39804 15337 - 79129	351 35	1706 1224 1602 - 4532	14688 17622 -	14688 17622 -	29428.5 22338 27634.5 - 79401		-26347	26619	13309.8	5 -	
85	1.Shri Govindbhai Bhudhiabhai	С	38/P plot-6 194	69	G.T. 701.00 54.50	10515	10515	162	700	10500	10500	14875	14875	-15	4375	2187.5	5	
	2.Shri Maganbhai	С	195		51.04													
	Shamjibhai 3.Shri Babarbhai Govanbhai	с	196		49.56													
	4.Smt.Gajaraben wd/o Dhulabhai Bhudarbhai	С	197		44.71													
	5.Smt.Kamuben wd/o Manilal Ramtabhai	С	198		19.20													
	6.Shri Babulal Bhailalbhai 7.Shri Bachubhai Bhailalbhai 8.Shri Somabhai Keshavbhai 9.Shri Shantilal Nathubhai 10.Shri Maganlal Somjibhai Shri Govindbhai Bhudhiabhai	с с с с с с	199 200 201 202 203 204		17.82 24.00 42.62 76.75 11.78 309.26 701.24													
	Shri Babarbhai Govanbhai Smt. Gajaraben wd/o Dhulabhai Bahadurbhai Smt. Kamuben Wd/o Manilal Ramtabhai Shri Bachubhai Bhulabhai Shri Somabhai Keshavbhai &others		Open Land		i.e. 701.00													
86	1.Shri Chaturbhai Nagindas Tanawala 2.Shri Ishwarlal Nagindas Tanawala 3.Shri Sumanlal Nagindas Tanawala	С	38/P PLOT-5 193	70	4101.00	63565.5	63565.5 562 64127.5	(F)	3883	60186.50	60186.50	60186.25	80572.25	-3941	20385.75	10192.88	3 - as per their sha	res
	1.Shri Ishwarlal Vrajlal 2.Shri Uttamram Varajlal		38/P Plot-1 -															



								REDISTRIP		Rule 21 & 3		NT					
					Origin			REDISTRIE		l plot			Contribution(Increment	Contribution	Addition to (+)	Net demand
				T		VALUE IN	RUPEES		Undev		RUPEES	eloped	+) compen sation(-)	(section 78) Column 10(a)	(Section 79) 50 % of Column	or deduction from (-)	from (+) or by owner being
ase No.	NAME OF OWNER	Tenure	City/R Survey Number	Number	Area in sq.Mtr.	Without reference to value of Structures in Rs. P.	Inclusive of Structures in Rs.P.	er Area in sq.Mtr.	Without reference to value of Structures in Rs. P.	Inclusive of Structures in Rs. P.	Without reference to value of Structures in Rs. P.	Inclusive of Structures in Rs. P.	(section 80) Column 9(b) minus Column 6(b)	minus Column 9(a)	12	Contribution to be made under other sections in Rs. P.	the addition of Columns REMARKS 11,13,14 in Rs. P.
1	2	3	3(a)	4	5	6(a)	6(b) 7	8	9(a)	9(b)	10(a)	10(b)	11	12	13	14	15 16
7/2	1.Shri Inddravadan	С	191 38/P Plot No.1P	71/A	7004.00	112064	112064 165 <u>1284</u> (T) 113348	6692	2 100380	100380	135513	135513	-12968	35133	17566.5	- as per their shar	+4598.50 1.)Rughts of owners in final plot, as pe in original plot. es 2).Rs.1284/- allowed for shifting the wire-fencing and compansation for trees.
	Jayantilal 2.Shri Dineshkumar Jayantilal Minors :- 3.Kishorkumar Jayantilal 4.Harshadkumar Jayantilal 5.Dipakkumar Jayantilal Guardian Jayantilal Chhaganlal	С	192	71/B	926.00	14816	14816 164	860.00	13760	13760	18275	18275	-1056	4515	2257.50	- as per their shar	+1201.50 1.)Rughts of owners in final plot, as per in original plot.
	Shri Chimanlal Vanmalidas Dakoria	С	88/P Plot No.6 190	72	2934.00	51345	51345 167 226 (FG) 51571	2791	46051.50	46051.50	60704.25	60704.25	-5519.50	14652.75	7326.38	-	+1805.88 Rs.226.00 allowed for shifting the wire fencing and gate.
	Shri Vasantlal Rangildas Bandaria	С	38/P Plot-7 189	73	2254.00	37191	37191 168 <u>179</u> (FG) 37370	2160) 35640	35649	46980	46980	-1730	11340	5670	-	+3940 Rs.179.00 allowed for shifting the wire fencing and gate.
	Shri Shantilal Rangildas Bandaria	С	38/P Plot-8 188	74	3428.00	56562	56562 169 402 (FGT) 56964	3299	54433.5	54433.5	71753.25	71753.25	-2530.5	17319.75	8659.88	-	+6129.38 Rs.402.00 allowed for shifting the wire fencing ,gate and compensation for trees.
	Smt.Kamlaben w/o Bhagvandas Nagindas Shri Bhagvandas Nagindas Kapadia	С	38/P Plot-9 187	75	3172.00	52338	52338 170 428 52766	3040) 50160	50160	66120	66120	-2606	15960	7980	-	+5374 1.Right of owners in final plot as per their shares in original plot 2.Rs.428.00 allowed for shifting the wire-fencing compensation
2	Shri Parsottamdas Nagindas Kapadiya	С	38/P Plot-10 186	76	1627.00	26845.50	26845.50 171 261.50	1518	3 25047	25047	33016.50	33016.50	-2060	7969.50	39840.75	-	for trees. +1924.75 Rs.246.00 allowed for shifting the wire fencing and compensation for trees.
	1.Shri Jamiyatram Nagindas Kapadiya Encumberences :- The Surat Peoples Co.Op. Bank Ltd.		38/P Plot-11 185	77	1607.00	26515.50 35.00 2655.50	26515.50 172	1519	25063.50	25063.50	33038.25	33038.25	-1487	7974.75	3987.37	-	+2500.37 Mortgagee if any existing this transferred to this final plot O.P. are hereby 2.Right of Morgages to receive Mortgaged amount only. 3.Rs.35/- allowed compensation .
94	1.Shri Vithaldas Durlabhbhai Randeria 2.Jethalal Durlabhbhai	с	38/P Plot-12 184	78	1583	26119.50	26119.50 173 247 (F.T.) 26366.50	1519	25063.50	25063.50	33038.25	33038.25	-1303	7974.75	3987.38	-	for trees +2684.38 1.Right of owners in final plot as per their shares in original plot
95	Shri Shivlal Kachrabhai " Gamanlal Rasiwala "		38/P Plot-13				2000.00										2.Rs.247/- allowed for shfiting the wire fencing and compensation for trees
		С	183	79	1528	25212	25212 174 <u>161</u> (F.G.) 25373	1464	24156	24156	31842	31842	-1217	7686	3843	-	+2626 1.Right of owners in final plot as per their shares in original plot 2.Rs.161/- allowed for shifting the wire fencing and gate.
	1.Shri Balvantrai Uttamram 2.Shri Thakordas Uttamram 3.Shri Tulsidas Uttamram 4.Shri Amrutlal Uttamram	с	38/P Plot-14 181	80	2373	41527.50	41527.50 175 428.00 (FT) 41955.50	2207	38622.50	38622.50	52416.25	52416.25	-3333	13793.75	6896.87	-	+3563.87 1.Rights of owners in final plot as per their shares in original plot

							F	INAL TO	WN PLANNING	SCHEME S	RM - F SURAT NO.(Rule 21 & 3		-KHATODAR	A)					
			1		Origin	al Plot			REDISTRIBU	TION AND			NT	Contribution(Increment	Contribution	Addition to (+)	Net demand	
					Oligin	VALUE IN	RUPEES				VALUE IN			+) compen sation(-)	(section 78) Column 10(a)	(Section 79) 50 % of Column		from (+) or by owner being	
ase Io.	NAME OF OWNER	Tenure	City/R Survey Number	Number	Area in sq.Mtr.	Without reference to value of Structures in Rs. P.	Inclusive of Structures in Rs.P.	Number	sq.Mtr.	Undeve Without reference to value of Structures in Rs. P.	Inclusive of Structures in Rs. P.	Without reference to value of Structures in Rs. P.	eloped Inclusive of Structures in Rs. P.	(section 80) Column 9(b) minus Column 6(b)	minus Column 9(a)	12	Contribution to be made under other sections in Rs. P.	the addition of	REMARKS
	2	3	3(a)	4	5	6(a)	6(b)	7	8	9(a)	9(b)	10(a)	10(b)	11	12	13	14	15	16
	New Holder :- 1.Shri Sunderlal Bhagvandas 2.Shri Harilal Ishwarlal 3.Shri Rameshchandra Dayabhai	С	38/P Plot-5/P 180	81/1	841	14717.50	14717.50	176	650	11375	11375	15437.50	15437.50	-3342.50	4062.50	2031.25	-	-1311.25	Rights of owners in final plot as per their shares in original plot
//2	1.Bai parvatiben w/o Nagindas Jagjivandas Chauhan	С	38/P plot-5/P 179	81/B	668	11356	11356	177	598	10166	10166	13305.50	13305.50	-1190	3139.50	1569.75	-	+379.75	
	1.Shri Ramanlal Motiram Desai 2.Shri Vasantlal Motiram Desai 3.Shri Indravadan Jayantilal Desai	С	38/P Plot-1 174	82	1530	25245	25245	178	1430	23595	23595	31102.50	31102.50	-1650	7507.50	3753.75	-	+2103.75	Rights of owners in final plot as per their shares in original plot
	1.Shri Shantilal Mohanlal Kapadia 2.Shri Manharlal Mohanlal Kapadia 3.Shri Dineshchandra Mohanlal Kapadia 4.Shri Jayvadan Mohanlal Kapadia 5.Shri Narendrakumar Mohanlal Kapadia 6.Shri Mahendrakumar Mohanlal Kapadia	С	38/P Plot-4 178	83	1460	24090	24090 570 24660		1352	22308	22308	29406	29406	-2352	7098	3549	-		Rights of owners in final plot as per their shares in original plot Rs.570/- allowed for shifting the wire fencing gate and compensation for trees
	Shri Amrutlal Chunilal Manawala	с	38/P Plot-3 177	84	917	15130.50	15130.50 413.00 15543.50		833	13744.50	13744.50	18117.75	18117.75	-1799	4373.25	2186.63	-	+387.63	Rs.413/- allowed for shifting the wire fencing and compensation for R.C.C. columns.
	1.Shri Nagindas Chunilal 2.Shri Dhansukhlal Chunilal 3.Shri Ratilal Nagindas as Partnership	С	38/P Plot-2/P 176	85/A	1219	20113.50	20113.50	181	1093	18034.50	18034.50	23772.75	23772.75	-2079	5738.25	2869.12	-	+790.13	Right of owners in final plot as per their shares in original plot
	1.Shri Gamanlal Krishnaram Jariwala 2.Shri Uttamram Krishnaram Jariwala	С	38/P Plot-2P 175	85/B	1164	19206	19206 180 19386	(F)	1055	17407.50	17407.50	22946.25	22946.25	-1978.50	5538.75	2769.78	-	+790.88	Right of owners in final plot as per their shares in original plot Rs.180/- allowed for shifting the
o I	The Gujarat Industrial Development Corporation, Ahmedabad.	С	39/1, 39/2 64 to 173	86 to 93	30173	422422	422422	183	30862	432068	432068	594093.50	594093.50	+9646	162025.50	81012.75	-	+90658.75	wire fencing
	The Gujarat Industrial Development Corporation, Ahmedabad has given on lesse 41 plots CTS No.123 To 125, 134 to 139 and plots in CTS No.173 for a period of 99 years to Khatodara Industrial Co.Op.Service Society Ltd's . President :- Shri B.K.Lekhadia other Rights : In CTS No.87 (area 81.94 sq.mts.) The Surat Electricity Co.Ltd. for 50years from Dt.16-8-71																		
s I	Trustees of Ahle Hastal Masjid under possession of Surat Sagrampura Luhar Sheri Shri Abdulrehman Shri Abdulvahed	С	41/2 54 to 61	94	2479	48340.50	48340.50	202	2362	42516	42516	54916.50	54916.50	-5824.50	12400.50	6200.25	-	+375.75	

							FI	INAL TO	WN PLANNIN REDISTRIB	(See UTION AND	Rule 21 & 3	35)						
					Origir	nal Plot				FINA				Contribution(+) compen	Increment (section 78)	Contribution (Section 79) 50	Addition to (+) or deduction	N fror
						VALUE IN	N RUPEES			Undev		N RUPEES	eloped	sation(-)	Column 10(a)		from (-)	0
Case No.	NAME OF OWNER	Tenure	City/R Survey Number	Number	Area in sq.Mtr.	Without reference to value of Structures in Rs. P.	Inclusive of Structures in Rs.P.	Number	Area in sq.Mtr.	Without reference to value of Structures in Rs. P.	Inclusive of Structures in Rs. P.	Without reference to value of Structures in Rs. P.	Inclusive of Structures in Rs. P.	(section 80) Column 9(b) minus Column 6(b)	minus Column 9(a) in Rs. P.	12	Contribution to be made under other sections in Rs. P.	the
1	2	3	3(a)	4	5	6(a)	6(b)	7	8	9(a)	9(b)	10(a)	10(b)	11	12	13	14	
	Shri Abdulsami Abdulsami Shri Abdulhai Abdul Sakur																	
111	Shri Ishwarlal Sagardas Dudhadhari	с	41/1 33 To 53	95	2251	42769.00	42769.00	201	2127	38286	38286	49452.75	49452.75	-4483	11166.75	5583.37	-	
112/2	New Holder :- Shri Bhagvandas Bhukhandas Jariwala	с	40/P 62/A	96/A/2	3821	70688.50	70688.50	187	3302	61087	61087	78422.50	78422.50	-9601.50	17335.50	8667.75	-	
12/1	New Holder :- 1.Shri Mohanlal Manchharam Jariwala 2.Shri Harshadlal Vrajlal Dokaria 3.Shri Aditram Vrajlal Dokaria 4.Shri Narendra Vrajlal Dokaria	Ag C	40/P 63+62/B	96/A/1	7641	141358.50	141358.50	186	6611	118998	118998	160316.75	160316.75	-22360.50	41318.75	20659.38	-	
12/3	Bai Kantaben wd/o Nandkishan Radhakishan	с	40/P 32	96/3	1217	25557	25557	199	1096	21920	21920	28222	28222	-3637	6302	3151	-	
			9/P Majura	97	GT: 465.00	9300	9300 9300	101	396	4851	4851	7326	7326	-6749	2475	1237.50	-	
113	1. Shri Bhanabhai	С	1589		31.49		11600	(П)										
	Narsinhbhai 2. Shri Somabhai Dhuliabhai	С	1590		32.72													
	3. Shri Nathubhai Jethabhai	С	1591		32.72													
	 Shri Jathiabhai Budhiabhai 	С	1592		28.05													
	5. Shri Chimanbhai Kachrabhai	С	1593		25.67													
	6. Shri Maganbhai Shukarbhai	С	1594		25.02													
	Shri Vasantlal Uttamram 7. Shri Budhiabhai Dhediabhai	С	1595		18.67													
	New Holder :- 8. Shri Bhikhiben w/o Chunilal Reva Shri Ganpat Chunilal Shri Goman Chunilal Minors :- Kanaiyalal Chunilal Manjulaben Chunilal Jasuben Chunilal Paliben Chunilal Pushpaben Chunilal Guardian Bhikhiben Chunilal	С	1596		41.39													
	9. Above owners of C.T.S. 1589 To 1596	С	1597		212.10													
	10.Shri Natvarlal Narainbhai	С	1977		16.94													
114	Shri Bhikhubhai Jerambhai	С	9/P Plot-11 1598	98	258	5160	5160 500 5660		224	2688	2688	4088	4088	-2972	1400	700	-	
115	Shri Ranchhodbhai Muljibhai	С	9/P Plot-10 1599	99	469	9380	9380	100	404	4949	4949	7474	7474	-6043	2525	1262.50	-	
116	1. Shri Makanbhai		9/P	100														
	Ranchhodbhai 2. Shri Sukhabhai Premabhai	С	Plot-9 1600 1601	-	233.17 238.73 471.90	9440	9440 5932 15372	99 (S)	404	4949	4949	7474	7474	-10423	2525	1262.50	-	
					i.e.' 472.00) 												
117	Shri Naranbhai Bhagubhai		9/P	101	448	8960	8960	98	404	4949	4949	7474	7474	-4455	2525	1262.50	-	



							F	INAL TO	WN PLANNIN REDISTRIB	G SCHEME	Rule 21 &	35)		A)				
				ļ	Origir	nal Plot				FINA				Contribution(+) compen	Increment (section 78)	Contribution (Section 79) 50	Addition to (+) or deduction	No fron
						VALUE IN	N RUPEES	-		Undev		N RUPEES	eloped	sation(-)	Column 10(a)		from (-)	01
Case No.	NAME OF OWNER	Tenure	City/R Survey Number	Number	Area in sq.Mtr.	Without reference to value of Structures in Rs. P.	Inclusive of Structures in Rs.P.	Number	Area in sq.Mtr.	Without reference to value of Structures in Rs. P.	Inclusive of Structures in Rs. P.	Without reference to value of Structures in Rs. P.	Inclusive of Structures in Rs. P.	(section 80) Column 9(b) minus Column 6(b)	minus Column 9(a)	12	Contribution to be made under other sections in Rs. P.	the
1	2	3	3(a)	4	5	6(a)	6(b)	7	8	9(a)	9(b)	10(a)	10(b)	11	12	13	14	
		с	Plot-8 1602	_			444 9404											
		Ŭ	1002															
118	1. Shri Pranlal Chimanlal 2. Shri Pranjivan Chimanlal	С	9/P Plot-7 1603	102	453	9060	9060 1450 10510) (FS)	384	4608	4608	3 7008	7008	-5902	2400	1200	-	
110	Shri Naranbhai Dahyabhai		9/P	103	441	8820	8820	0 135	384	4608	4608	7008	7008	-9802	2400	1200		
113	enin Haranonar Danyabriar		Plot-6	100		0020	5590	(FTS)	504	4000	4000	. 1000	1000	-5002	2400	1200		
1		С	1604				1441(D										
120	New Holder :- 1.Bai Nani wd/o Balubhai Ghelabhai 2.Shri Arvindbhai Chhotubhai 3.Shri Hasmukhbhai Chhaniabhai 4.Smt.Sukhaiben Babubhai Minors :- Dineshbhai Chhotubhai Ushaben Chhotubhai Jamnaben Chhotubhai Mangiben Chhotubhai Gurdian Bai Mani wd/o Balubhai Ghelabhai	С	9/P Plot-5 1605	104	415	8300	8300 190 8490	(T)	347	4164	4164	6332.75	6332.75	-4326	2168.75	1084.38	-	
121	Shri Ramjibhai Dayaram	с	9/P Plot-4 1606	105	417	8340	8340 468 8808	B (F)	395	4740	4740	7208.75	7208.75	-4068	3 2468.75	1234.38	-	
122	New Holder :- 1. Shri Keshavbhai Balubhai Ahir 2. Smt.Valiben wd/o Ratilal Babubhai	С	9/P Plot-3 1607	106	422	8440	844(1774 10214	4 (FS)	392	7742	7742	2 10976	10976	-2472	2 3234	1617	-	
		С	Plot-2 1608	107	839	16780		6 (F)	711	14042.25	14042.25	5 19908	19908	-3133.75	5 5865.75	2932.87	-	
124	New Holder :- 1.Shri Babubhai Manchharam Jariwala 2.Shri Tulsidas Kalidas Manilawala	С	9/P Plot-1 1609	108	777	15540) (F)	660	13035	13035	5 18480	18480	-3075	5 5445	27122.50	-	
125	Shri Nanubhai Nathubhai Patel	С	10/3 1610	109	1827	36540	3654(0 195 191	1413 135		2700	3543.75	3543.75	i	5 11088	5544		
126	Shri Nathubhai Ranchhodji Shri Parsottam Ichcharam	с	<u>10/2</u> 1611	110	1122	22440	22440 1309 23749	5 (S)	866	15588	15588	21866.50	21866.50	-8157	6278.50	3139.25	-	
127	1.Smt. Hasmukhben Jayantilal 2.Shri Devchand Prabhubhai 3.Smt.Revaben wd/of Ranchhodbhai Parbhubhai 4.Smt.Urmilaben d/o Ranchhodbhai Parbhubhai 5.Madanben d/o Ranchhodbhai Parbhubhai	New	10+194 1612	111	4779	95580		0 198 0 (HTW)	3842	76840	76840	112378.50	112378.50	-19570	35538.50	17769.25	-	
128	Partners of M/s Bhagvandas Nathubhai Randeria		42/P 43/P Plot-4															

Net demand om (+) or by owner being le addition of Columns 11,13,14 in Rs. P.	REMARKS
15	16
-4702	wire fencing Rights of owners in final plot as per their shares in original plot
	Rs.1450/- allowed for shifting the wire fencing and Kachcha Structure
-8602	Rs. 5590/- allowed for shifting the wire fencing and compensation for Kachcha Structure and trees.
-3241.62	1.Right of owners in final plot as per their shares in original plot
	2.Rs.190/- allowed for compensation for trees.
-2833.62	Rs.468/- allowed for shifting the wire fencing.
-855	Rights of owners in final plot as per their shares in original plot Rs.1774/- allowed for shifting the wire fencing and compenstion for
-200.88	Kachcha Structure Rs.396/- allowed for shifting the wire fencing
-352.50	Rights of owners in final plot as per their shares in original plot Rs.570/- allowed for shifting the wire fencing
-2862	
-5017.75	1.Rights of owners in final plot as per their shares in original plot
1000 70	2.Rs.1305/- allowed for Kachcha Structure 1.Rights of owners in final plot as
-1800.75	 Rights of owners in final plot as per their shares in original plot Right of Collector for State Government to receive compensation as per prevailling rules maintained. Rs.830/- allowed for shifting the hut & compensation for a tree & wall

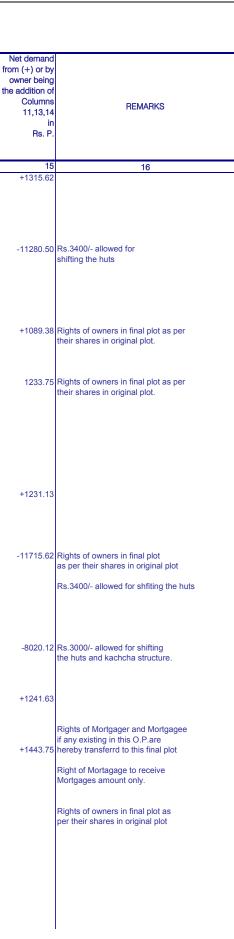
						FI	NAL TO	WN PLANNIN	G SCHEME	RM - F SURAT NO. Rule 21 & 3		KHATODAR	(A)					
								REDISTRIB	UTION AND	VALUATION		Т						
				Origina	al Plot VALUE IN	BUPEES			FINA		RUPEES		Contribution(+) compen	Increment (section 78)	Contribution (Section 79) 50	Addition to (+) or deduction	Net demand from (+) or by	
				-	VALUE IN				Undeve		Devel	oped	sation(-)	Column 10(a)	% of Column	from (-)	owner being	
Se NAME OF OWNER	Tenure	City/R Survey Number	Number	Area in sq.Mtr.	Without reference to value of Structures in Rs. P.	Inclusive of Structures in Rs.P.	Number	Area in sq.Mtr.	Without reference to value of Structures in Rs. P.	Inclusive of Structures in Rs. P.	Without reference to value of Structures in Rs. P.	Inclusive of Structures in Rs. P.	(section 80) Column 9(b) minus Column 6(b)	minus Column 9(a) in Rs. P.	12	Contribution to be made under other sections in Rs. P.	the addition of Columns 11,13,14 in Rs. P.	REMARKS
2		2(a)	4	5	6(a)	C(b)	7	0	0(a)	9(b)	10(a)	10/6)	44	10	10	14	15	10
2 1.Shri Bhagvandas Nathubhai 2.Shri Mohanlal Bhagvandas 3.Shri Dahyabhai Bhagvandas 4.Shri Balvantrai Bhagvandas 5.Shri Arvindlal Bhagvandas 6.Minors :- Vasantlal Bhagvandas Guardian Bhagvandas Nathubhai	C	3(a) Khatodara 30	4	448	<u>6(a)</u> 7168	6(b) 7168	211	448	9(a) 7168	9(0) 7168	10(a) 10192	10(b) 10192		<u>12</u> 3024	<u>13</u> 1512	-		16 1.Rights of owners in final plot as per their shares in original plot
9 Shri Ishwarlal Nathubhai Shrerdiwala	С	42/3+43/2/P Plot-5 29	113	471	8007	8007 314 8321	213 (PF)	421	7157	7157	9577.75	9577.75	-1164	2420.75	1210.38	-		Rs.314/- allowed for shifting handpum and wire fencing
 Partners of M/s Rangildas Shivlal's Firm Shri Rangildas Shivlal Shri Champaklal Shivlal Shri Gamanlal Shivlal Shri Balvantrai Shivlal Shri Ratilal Shivlal 	с	42P,43P Plot-1 28	114	574	9758	9758 335 10093	214 (PF)	528	8976	8976	11748	11748	-782	2772	1386	-		 Rights of owners in final plot as per their shares in original plot Rs.335/- allowed for shifting handpl and wire fencing
 Partners of M/s. Uttamram Chhaganlal Gajjar's firm 1.Shri Chhaganlal Narsinhdas Gajjar 2.Shri Chhotalal Chhaganlal Gajjar 	с	42/P 43/P 31	115	594	9504	9504	210	594	9504	9504	13216.50	13216.50) -	3712.50	1856.25	-	+1856.25	1.Rights of owners in final plot as per their shares in original plot
2 Shri Tulsidas Kalidas Lungiwala	С	42P, 43P 27	116	2308	43852	43852	209	2227	42313	42313	57345.25	57345.25	5 -1539	15032.25	7516.13	-	+5977.13	
 Shri Bhaidas Kashiram Shri Mulchand Kashiram Shri Hasmukhlal Kashiram Shri Uttamram Kashiram Shri Ishwarlal Kashiram 	С	42P, 43P Plot-3 26	117	469	8911	8911	208	469	8911	8911	11842.25	11842.25	; -	2931.25	1465.63	-	+1465.63	1.Rights of owners in final plot as per their shares in original plot
 Shri Chhabildas Chunilal Shri Chimanlal Kashiram Shri Bhaidas Kashiram 	С	42P 43P Plot-2 25	118	594	10395	10395 170	206 (FG)	552	9660	9660	12558	12558	-905	2898	1449	-	+544	1.Rights of owners in final plot as per their shares in original plot
5 1.Smt.Gulabben Kashiram		42P,43P				10565	()											2.Rs.170/- allowed for shifting the wir fencing and gate
2.Partners of Bhupendra Chhotalal & Co. Kishorchandra Chhotalal Dhansukhlal Chhotalal Bhupendra Chhotalal 3.Shri Jagjivan Jivanbhai Shri Naginbhai Jivanbhai	C C C	22 23 24	119 i.e.	468.56 148.12 <u>1381.44</u> 1998.12 1998.00	39960	39960 234 40194	206 (F)	1882	37640	37640	50343.50	50343.50) -2554	12703.50	6351.75	-		Right of owners in final plot as per their shares in original plot. Rs.234/- allowed for shifting the wire fencing
6 Shri Bhagvandas Gangaram Singapuri	С	42P, 43P 17	120	2517	44047.50	44047.50 306.00 44353.50		2394	41895	41895	54463.50	54463.50	-2458.50	12568.50	6284.25	-		Rs.306/- allowed for shifting the wire fencing
 Shri Kantilal Dahyabhai Shri Jayantilal Dahyabhai Shri Thakorbhai Dahyabhai Shri Ishwarlal Dahyabhai Shri Harishkumar Dahyabhai 	С	42P,43P 16	121	979	16643	16643 152 16795	219 (FG)	954	16218	16218	21226.50	21226.50	-577	5008.50	2504.25	-		Right of owners in final plot as per their shares in original plot. Rs.152/- allowed for shifting the wire
3 Shri Narbheram Uttamram Tanawala	С	42P,43P 15	122	1277	21709	21709	218	1233	20961	20961	27435.25	27435.25	i -978	6473.25	3236.63	-		fencing and gate. Rs.230/- allowed for shifting the wire

							FI	INAL TO	WN PLANNIN	G SCHEME S	RM - F SURAT NO.6 Rule 21 & 3	•	-KHATODAR/	۹)					
									REDISTRIB				NT						
					Origin	al Plot	DUDEEO			FINA	AL PLOT VALUE IN RUPEES			Contribution(+) compen	Increment (section 78)	Contribution (Section 79) 50	Addition to (+) or deduction	Net demand	
						VALUE IN	RUPEES			Undeve			eloped	sation(-)	Column 10(a)		from (-)	from (+) or by owner being	
ase No.	NAME OF OWNER	Tenure	City/R Survey Number	Number	Area in sq.Mtr.	Without reference to value of Structures in Rs. P.	Inclusive of Structures in Rs.P.	Number Area in sq.Mtr.	1	Without reference to value of Structures in Rs. P.	Inclusive of Structures in Rs. P.	Without reference to value of Structures in Rs. P.	Inclusive of Structures in Rs. P.	(section 80) Column 9(b) minus Column 6(b)	minus Column 9(a)	12	Contribution to be made under other sections in Rs. P.		REMARKS
1	2	3	3(a)	4	5	6(a)	6(b)	7	8	9(a)	9(b)	10(a)	10(b)	11	12	13	14	15	16
	-		5(a)	4	5	U(a)		(FG)	Ů	9(d)	0(0)	10(d)	10(0)		12	10	14		fencing and gate.
39	Shri Ishwarlal Manchharam Jariwala	С	42P,43P 14	123	1292	21964	21964 230 22194		1239	21063	21063	27567.75	27567.75	-1131	6504.75	3252.38	-		Rs.230/- allowed for shifting the wire fencing and gate.
40	1.Shri Babubhai Ishwarlal Patel 2.Smt.Hiraben wf/o Narottambhai Ishwarlal Patel	с	42P,43P 13	124	1601	21217	21217	216	1526	25942	25942	34716.50	34716.50	-1275	8774.50	4387.25	-		Rights of owner in Final plot, as per their shares in original plot.
41	Shri Mohanlal Lallubhai Singapuri Shri Kanchanlal Jamnadas Singapuri Shri Bhagvandas Chhaganlal Singapuri	Ag	44/P Plot-B6 12	125	3057	55026	55026	231	2960	53280	53280	68820	68820	-1746	15540	7770	-		Rights of owner in Final plot, as per their shares in original plot.
42	1.Shri Kanchanlal Jagjivandas 2.Shri Achratlal Jagjivandas 3.Shri Chandravadan Jagjivandas 4.Shri Shantilal jagjivandas	с	44/P Plot-B-1 11	126	497	8946	8946	230	475	8550	8550	11043.75	11043.75	-396	2493.75	1246.88	-		Rights of owner in Final plot, as per their shares in original plot.
143	Shri Shantilal Jagjivandas	с	44/P Plot-B-2 10	127	495	8910	8910	229	472	8496	8496	10974	10974	-414	2478	1239	-	+825	
44	Shri Chandravadan Jagjivandas	С	44/P Plot-B-3 9	128	492	8856	8856	228	470	8460	8460	10927.50	10927.50	-396	2467.50	1233.75	-	+837.75	
45	Shri Chandulal Jagjivandas	С	44/P Plot-B-4 8	129	492	8856	8856	227	470	8460	8460	10927.50	10927.50	-396	2467.50	1233.75	-	+837.75	
46	Shri Acharatlal Jagjivandas Jariwala	С	44/P Plot-B-5 7	130	491	8838	8838	226	470	8460	8460	10927.50	10927.50	-378	2467.50	1233.75	-	+855.75	
47	Shri Kanchanlal Jagjivandas Jariwala		44/P Plot-B-1 6	131	492	8856	8856	225	471	8478	8478	10950.75	10950.75	-378	2472.75	1236.37	-	+858.37	
48	Shri Anilkumar Mohanlal		44/P																
40	Bunki	Ag	1	132	7061	158872.50 (KSW)	158872.50 <u>1100.00</u> 159972.50	232 185	5403 611 6014	121567.50 11303.50 132871.00	132871.00	171545.25 132892.25 184834.50	184834.50	-27101.50	51963.50	25981.75	-		Rs.1100/- allowed for shifting charge of wire fencing,Kachcha structure and compensation for well.
	Partner of M/s. G.C.Davar & Sons firm Gurubachanlal Gyanchand Davar	C C	44P 2 3	133 i.e.	4141.00 1987.54 6128.54 6129.00		144031.50	233	3730	87655.00	87655.00	122157.50	122157.50						
				1.0.	0120.00	(FG)	144031.30 2476 146507.50	222	500 885 5115	10500.00 14602.50 112757.50	10500.00 14602.50 112757.50	14375.00 19248.75 155781.25	14375.00 19248.75	-33750	43023.75	21511.88	-		Rs.2476/- allowed for shifting charge wire fencing and gate.
50	1.Shri Mulchanddas Chhaganlal Jariwala 2.Shri Thakorlal Chhaganlal Jariwala 3.Shri Ishwarlal Chhaganlal Jariwala 4.Shri Jashwantlal Chhaganlal Jariwala	с	44/P 5	134	1413	29673	29673 500 30173	224 (FG)	1458	30618	30618	41188.50	41188.50	+445	10570.50	5285.25	-	+5730.25	Rights of owners in final plot as per their shares in original plot Rs.500/- allowed for shifting charge wire fencing and gate.
	1.Shri Maganlal Somabhai 2.Shri Madanlal Somabhai 3.Shri kanchanlal Somabhai	с	44/P 18	135	379	7580	7580	223	507	10140	10140	13308.75	13308.75	+2560	3168.75	1584.38	-		Rights of owners in final plot as per their shares in original plot

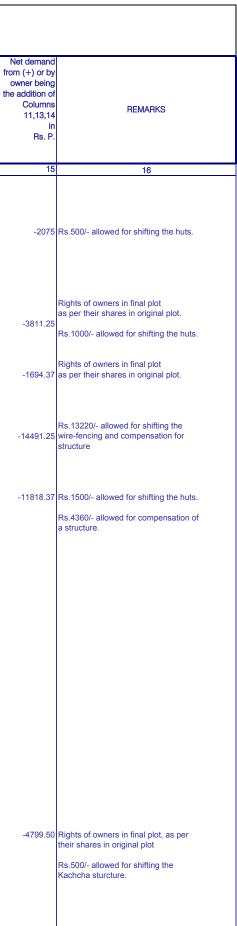
							FI		WN PLANNIN	G SCHEME (See	Rule 21 & 3	5)		(A)					
					Origin	al Plot			REDISTRIB		VALUATION	STATEME	NT	Contribution(Increment	Contribution	Addition to (+)	Net demand	
						VALUE IN	RUPEES			Undeve	VALUE IN		aloped	+) compen sation(-)	(section 78) Column 10(a)	(Section 79) 50 % of Column	or deduction from (-)	from (+) or by owner being	
Case No.	NAME OF OWNER	Tenure	City/R Survey Number	Number	Area in sq.Mtr.	Without reference to value of Structures in Rs. P.	Inclusive of Structures in Rs.P.	Number	ber Area in sq.Mtr.	Without reference to value of Structures in Rs. P.	Inclusive of Structures	Without	Inclusive of Structures in Rs. P.	(section 80) Column 9(b) minus Column 6(b)	minus Column 9(a)	12	Contribution to be made under other sections in Rs. P.	the addition of Columns 11,13,14 in Rs. P.	REMARKS
1	2	3	3(a)	4	5	6(a)	6(b)	7	8	9(a)	9(b)	10(a)	10(b)	11	12	13	14	15	16
152	 4.Shri Natvarlal Somabhai 1.Shri Chaturlal Nagindas 2.Ishwarlal Nagindas 3.Shri Sumanlal Nagindas 	с	42P,43P 19	136	3627	72540	72540 1440 73980		3419	68380	68380	93167.75	93167.75	5 -5600	24787.75	12393.88	} -		Rights of owners in final plot as per their shares in original plot Rs.1440/- allowed for shifting the
	1.Smt.Parvatiben wf/o Bhagvandas Chunilal Bakhaswala 2.Shri Shantilal Bhagvandas Bakhaswala 3.Shri Balvantrai Bhagvandas Bakhaswala	С	42/2P 21	137	4408	94772	94772	205	4287	87883.50	87883.50	116820.75	116820.75	-68885	28937.25	14468.62	-	+7580.12	wire fencing gate kachcha structure and compensation for trees. Rights of owners in final plot as per their shares in original plot Final plot value in its undeveloped condition is considered Rs.21.50/- sq.mt.with the result that an increment is reduced 1.00 Rs. sq.mt. by the Board of Appeal.
54	Shri Suryakant Maganlal Mehta	С	1/P 457	138	590	12390	12390	234	463	9723	9723	13311.25	13311.25	-2667	3588.25	1794.12	2 -	-872.88	
	Government of Gujarat Surat District Jail.	DO	1/A/1 458	139/A	24985	549670	549670 1692 551362		22100	486200	486200	602225	602225	65162	116025	58012.50) _	-7149.50	Rs.1692/-allowed for shifting the wire fencing and compensation for trees and structure.
	Government of Gujarat Vahivatkarta :- Executive Engineer (R & B) P.W.D.Surat.	DD	1/A/P 459 To 509	139/B	14850	297000	297000	236	13141	262820	262820	331810.25	331810.25	5 -34180	68990.25	34495.13	-	+315.13	
& 57	Khatodara Industrial & Co. Op.Service Society Ltd. President :- Shri Bhagvandas Krishnaram Lakhadia The Surat Electricity Co. Ltd. C 42.78 ssq.mts. of land of CTS No.699 on lease from 1-8-70 for 50 years.	С	2+3/1P 510 To 700	140 & 141	28578	471537	471537	237 238	5660 20154 25814	93390 <u>332541</u> 425931	93390 <u>332541</u> 425931	128765 458503.50 587268.50	128765 458503.50 587268.50)	161337.50	80668.75	; -	+35062.75	
	1.Shri Gangaram Shivram Patel 2.Shri Ishwarbhai Ganeshbhai Patel 3.Shri Chimanlal Bechardas patel	С	3/2+ 4P Plot-44/P 701	142	1117	24574	24574	239 193	749 141 890	16103.50 2820.00 18923.5	16103.50 2820.00 18923.5	20784.75 3701.25 24486	20784.75 3701.25 24486		5562.50	2781.25	-		Rights of owners in final plot as per their shares in original plot.
	1.Shri Tribhovandas Motiram Patel 2.Shri Mohanlal Motiram Patel 3.Shri Chaturlal Tulsidas Patel 4.Shri Hiralal Chelabhai Patel	с	3/2+4P Plot-44P 702	143	837.00	18414	18414	240 192	568 134 702	13064 2680 15744	13064 2680 15744	17182 3517.50 20699.50	20699.50	-2670	4955.50	2477.75	; -	-192.25	Rights of owners in final plot as per their shares in original plot.
	Surat Municipal Corporation Surat.	С	3P,4P 703	144	1034.00	22748	22748	241	960	21120	21120	21120	21120) -1628	-	-	-	-1628	Primary School be hence exempted from incremental contribution.
	Shri Amthalal Shambhubhai Patel	С	3/2+4P Plot-40 704	145	834.00	18348	18348	242	789	17358	17358	21500.25	21500.25	5 -990	4142.25	2071.13	6 -	+1081.13	
	1.Shri Ishwarlal Kanjibhai Patel New Holder :- 2.Shri Shivrambhai Ramchandradas Patel	с	3/2+4P Plot-35 705	146	770.00	16940	16940 260 17200	243 (FG)	722	15884	15884	19674.50	19674.50) -1316	3790.50	1895.25	; -		Rights of owners in final plot as per their shares in original plot. Rs.260/- allowed for shifting the

							FI	NAL TOV	VN PLANNIN	G SCHEME S	RM - F SURAT NO. Rule 21 & 3		-KHATODAR	A)					
									REDISTRIB	UTION AND \	ALUATION		NT						
					Origina	I Plot VALUE IN	BUPEES			FINAL PLOT VALUE IN RUPEES				Contribution(+) compen	Increment (section 78)	Contribution (Section 79) 50	Addition to (+) or deduction	Net demand from (+) or by	
					-	WILDE IN				Undeve			eloped	sation(-)	Column 10(a)	% of Column	from (-)	owner being	
ase Io.	NAME OF OWNER	Tenure	City/R Survey Number	Number	sq.Mtr.	Without reference to value of Structures in Rs. P.	Inclusive of Structures in Rs.P.	Number	nber Area in sq.Mtr.	Without reference to value of Structures in Rs. P.	Inclusive of Structures in Rs. P.	Without reference to value of Structures in Rs. P.	Inclusive of Structures in Rs. P.	Column 9(b)	inus Column in Rs.	12	Contribution to be made under other sections in Rs. P.		REMARKS
1	2	3	3(a)	4	5	6(a)	6(b)	7	8	9(a)	9(b)	10(a)	10(b)	11	12	13	14	15	
2 3 4	Shri Punamchand Jamnadas Madrasi Shri Ratilal Jamnadas Madrasi Shri Harkishandas Jamnadas Madrasi Shri Jagmohandas Jamnadas Madrasi Shri Tuljaram Jamnadas Madrasi	С	3/2+4P Plot-30 To 34 706	147	3065.00	73560	73560 496 74056	244 (FT)	2957	70968	70968	92406.25	92406.25	-3088	21438.25	10719.13	-		wire fencing and gate. Rights of owners in final plot as per their shares in original plot. Rs.496/- allowed for shifting the wire fencing and compensation for . trees
2	.Shri Chimanlal alis Dhirajlal Kashiram .Shri Jekishandas Kashiram	С	3/2+4P Plot-29 707	148	476.00	9520	9520	245	476	9520	9520	12019	12019	-	2499	1249.50	-	+1249.50	Rights of owners in final plot as per their shares in original plot.
65 E	ai Vinakumari Sonusa	С	3/2+4P Plot-28 708 To 712	149	510.00	11730	11730	246	510	11730	11730	14917.50	14917.50	-	3187.50	1593.75	-	+1593.75	
6 E	ai Dhanuben wd/o alidas Nanubhai	с	3/2+4P Plot-24 713 To 715	150	613.00	14099	14099	247	613	14099	14099	17930.25	17930.25	-	3831.25	1915.63	-	+1915.63	
	hri Makanbhai Jagabhai hir	С	3/2+4P Plot-25 716 To 720	151	241.00	5061	5061	248	241	5061	5061	6326.25	6326.25	-	1265.25	632.62	-	+632.62	
	.Shri Jamiyatram Nandram Bhagat .Laxmiben wf/o Jamiyatram Nandram	С	3/2+4P Plot-25P 721 To 724	152	300.00	6300	6300	249	300	6300	6300	7875	7875	-	1575	787.50	-	+787.50	Rights of owners in final plot as per their shares in original plot
	hri Balvantrai Uttamram İhatri	С	3/2+4P Plot-26P 725	153	396.00	8316	8316	250	396	8316	8316	10395	13095	-	2079	1039.50	-	+1039.50	
1 F 2	lew Holder :- .Bai Ambaben D/o Durlabhbhai Vala lolder :- .Bai Laxmiben D/o Devaji Dahya	C C	3/2+4P Plot-26P 726 To 730 731	154	162.00 <u>157.00</u> 319.00	6699	6699	251	319	6699	6699	8373.75	8373.75	-	1674.75	837.38	-		Rights of owners in final plot as per their shares in original plot
	hri Durgaprasad indaprasad Mishra	С	3/2+4P Plot-26P 732 To 736	155	260.00	5460	5460	252	240	5040	5040	6300	6300	-420	1260	630	-	+210	
2 3 4 5	Shri Maganlal Morarji Tapali Shri Keshavlal Morarji Tapali Shri Chandulal Dahyabhai Tapali Shri Hargovandas Morarji Tapali Owners as above at Sr.No.1 to 4.	C C C C C	3/2+4P Plot-27 737 738 739 740 741	156 i.e.	42.22 45.47 51.42 52.49 <u>281.15</u> 472.75 473.00	8987	8987	253	473	8987	8987	11470.25	11470.25	-	2483.25	1241.63	-	+1241.63	Rights of owners in final plot as per their shares in original plot
	ai Revaben wd/o allubhai Nathubhai		3/2+4P Plot-11																

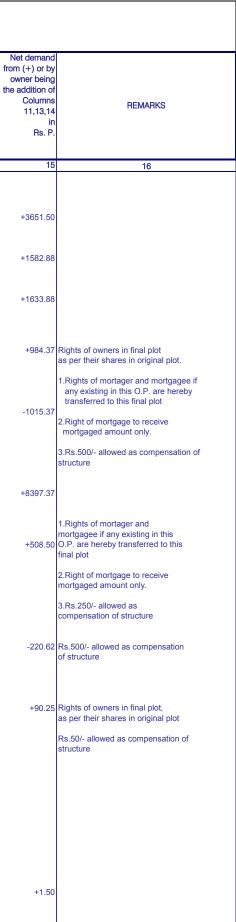
							F	INAL TO		G SCHEME	Rule 21 &	35)	-KHATODAR	A)				
					Origir	nal Plot				FINA				Contribution(+) compen	Increment (section 78)	Contribution (Section 79) 50	Addition to (+) or deduction	fron
						VALUE IN	RUPEES	-		Undeve			eloped	sation(-)	Column 10(a)		from (-)	ov
Case No.	NAME OF OWNER	Tenure	City/R Survey Number	Number	Area in sq.Mtr.	Without reference to value of Structures in Rs. P.	Inclusive of Structures in Rs.P.	Number	Area in sq.Mtr.	Without reference to value of Structures in Rs. P.	Inclusive of Structures in Rs. P.	Without reference to value of Structures in Rs. P.	Inclusive of Structures in Rs. P.	(section 80) Column 9(b) minus Column 6(b)	minus Column 9(a) in Rs. P.		Contribution to be made under other sections in Rs. P.	r
1	2	3	3(a)	4	5	6(a)	6(b)	7	8	9(a)	9(b)	10(a)	10(b)	11	12	13	14	
		С	778 To 782	157	633.00	12027	12027	254	617	11723	11723	14962.25	14962.25	-304	3239.25	1619.62	-	-
174	1.Shri Husain Hajikarimbhai 2.Shri Abdul Hajikarimbhai 3.Halimabibi wd/o Ibrahim Hajikarimbhai Minors :- Iqubal Ibrahim's Gulam Ibrahim's Guardian Abdul	С	3/2+4P Plot-1 to 4 783 To 812	158	923.00	22613.50	22613.50 3400.00 26013.50	(H) 114	428 300 728		12072 2400 12672	4275	4275		4122	2061	-	
175	Hajikarimbhai 1.Shri Chhabildas Lallubhai Mali 2.Bai Revaben wd/o Lallubhai Nathubhai	с	3/2+4P Plot-12 771 To 777	159	532.00	11172	11172	256	519	10899	10899	13623.75	13623.75	-273	2724.75	1362.38	3 -	-
176	 Shri Amrutlal Dahyabhai Tapali Nandiben wd/o Dahyabhai Morarbhai Shri Champaklal Dahyabhai Shri Kanchanlal alias Jashwantlal Dahyabhai Shri Amrutlal Dahyabhai as a Guardian of Ramanlal Dahyabhai 	C C	3/2+4P Plot-13 769 770	160 i.e.	290.12 180.12 470.24 470.00	9870	9870	275	470	9870	9870	12337.50	12337.50	-	2467.50	1233.75	; -	
177	Shri Jivanbhai Vitthalbhai Patel	С	3/2+4P Plot-14 768	161	469.00	9849	9849	258	469	9849	9849	12311.25	12311.25	-	2462.25	5 1231.13	; -	-
178	Shri Ishmailbhai Husainbhai Shri Mohmadbhai Husainbhai	с	3/2+4P Plot-1To4 813 To 842	162	979.00	23496	23496 3400 26896		426 345 771		10224 2760 12984	4916.25	4916.25		4392.75	5 2196.38	3 -	
179	Shri Rehmanbhai Umarbhai	с	3/2+4P Plot-4P+5 843 To 864	163	576.00	14112	14112 3000 17112		260 195 455		6240 1560 7800	2778.75	2778.75		2583.75	i 1291.88	3 -	-
180	Shri Hasmukhlal Nanabhai Patel	С	3/2+4P Plot-15 747 To 767	164	473.00	9933	9933	261	473	9933	9933	12416.25	12416.25	-	2483.25	5 1241.63	3 -	-
181	Shri Harjibhai Amibhai Rayka Encumberances :- State Bank of Saurastra, Surat Br.	с	3/2+4P Plot-16 742 To 746	165	462.00	10857	10857	262	462	10857	10857	13744.50	13744.50	-	2887.50) 1443.75	; -	-
182	New Holder :- 1.Shri Ramanlal Vallabhdas Panchal 2.Shri Bhikhubhai Vallabhdas Panchal 3.Shri Mohanlal Narandas himself and as a guardian of minors :- Manharlal Mohanlal Maheshbhai Mohanlal Ashok Mohanlal 4.Shri Sumanbhai Mohanlal Panchal	С	3/2+4P Plot-6P 867	166	247.00	5804.50	5804.50	263	229	5381.50	5381.50	6698.25	6698.25	-423	1316.75	658.38	3	



							F	INAL TO	WN PLANNIN REDISTRIB	G SCHEME (See UTION AND	Rule 21 & VALUATIO	35)		(A)				
					Origir	nal Plot	N RUPEES		1	FINA		N RUPEES		Contribution(+) compen	Increment (section 78)	Contribution (Section 79) 50	Addition to (+) or deduction	fro
						VALUE IN	NUPEES	-		Undev			eloped	sation(-)	Column 10(a)		from (-)	
Case No.	NAME OF OWNER	Tenure	City/R Survey Number	Number	Area in sq.Mtr.	Without reference to value of Structures in Rs. P.	Inclusive of Structures in Rs.P.	Number	Area in sq.Mtr.	Without reference to value of Structures in Rs. P.	Inclusive of Structures in Rs. P.	Without reference to value of Structures in Rs. P.	Inclusive of Structures in Rs. P.	(section 80) Column 9(b) minus Column 6(b)	minus Column 9(a) in Rs. P.		Contribution to be made under other sections in Rs. P.	
1	2	3	3(a)	4	5	6(a)	6(b)	7	8	9(a)	9(b)	10(a)	10(b)	11	12	13	14	
	5.Pravinchandra Nagindas Ghiwala																	
183		C C	3/2+4P Plot-6P 865 866	167 i.e.	20.65 277.55 248.20 248.00		6200 500 6700		200	4000	4000	5250	5250	-2700	1250	625	; -	
184	1.Bai Maniben W/o Gulabdas Ranchhoddas 2.Shri Vitthaldas Ambaram	C C	3/2+4P Plot-7P 868 869	168 i.e.	191.75 189.23 380.98 381.00	-	9525 1000 10525				4532.50 1196.25 5728.75	2102.50	2102.50		5 1970	985	i -	
185	(Bai Jamnaben wd/o Mavabhai Mathubhai) Shri Madanlal Mohanlal Kapadia Sarojben Madanlal Kapadia	С	3/2+4P Plot-7P 870	169	386.00	9264	9264	2 65	287	6816.25	6816.25	8323	8323	-2447.75	1506.75	5 753.38	3 -	
186	Shri Arjunbhai Amibhai Rayaka	С	3/2+4P Plot-8 871 To 874	170	747.00	18675	18675 13220 31895		630	15750	15750	19057.50	19057.50	-16145	3307.50) 1653.75	5 -	
187 (a) i iii iv (b) i i iii iii iv	Shri Sumantrai Khandubhai Desai Owners of Super Structure : Sanjuben Wd/o Parsottam Madhabhai Shri Chunilal Parsottam Patel Shri Rameshchandra Parsottam Patel Shri Chandrakant Parsottam Patel Sanjuben Wd/o Parsottam Madhabhai as a guardian of Minors :- Bhatarkumar Parsottam Dharnendra parsottam On the land of CTS Nos.889 to 905 Owners of super sturcture : Bai Maniben Wd/o Harji Vesta Ishwarbhai Harjibhai Vestabhai Kantibhai Harjibhai Vestabhai Ramanbhai Harjibhai Vestabhai Ramanbhai Harjibhai Vestabhai On the land of CTS Nos.906 To 910.	С	3/2+4P Plot-9/10 889 To 910	171	1248.00	33696	3369 1500 35196 4360 39556) (H) 8	969	24709.50	24709.50	30765.75	30765.75	-14846.50	6056.25	3023.13		
188	1.Shri Ramanbhai Nathubhai Desai 2.Parsottambhai Madhabhai Patel 3.Shri Ramanlal Nathubhai Patel 4.Shri Balvantrai Nathubhai Desai 5.Shri Nanubhai Nathubhai Desai	с с с с	3/2+4P Plot-19,20/P 911 912 913 914 915	172	330.41 202.06 245.96 267.09 298.87 1344.39			268 0 5 5	1012	24288	24288	31625	31625	5 -8468	5 7337	, 3668.50) -	



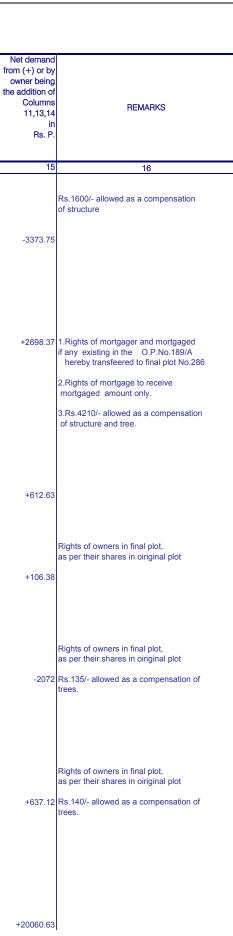
										(See UTION AND		35)						
					Origir	al Plot VALUE IN				FINA				Contribution(+) compen	Increment (section 78)	Contribution (Section 79) 50	Addition to (+) or deduction	fro
						VALUE IN	HUPEES			Undev		N RUPEES	eloped	sation(-)	Column 10(a)		from (-)	
Case No.	NAME OF OWNER	Tenure	City/R Survey Number	Number	Area in sq.Mtr.	Without reference to value of Structures in Rs. P.	Inclusive of Structures in Rs.P.	Number	Area in sq.Mtr.	Without reference to value of Structures in Rs. P.	Inclusive of Structures in Rs. P.	Without reference to value of Structures in Rs. P.	Inclusive of Structures in Rs. P.	(section 80) Column 9(b) minus Column 6(b)	minus Column 9(a) in Rs. P.	12	Contribution to be made under other sections in Rs. P.	r
1	2	3	3(a)	4	5	6(a)	6(b)	7	8	9(a)	9(b)	10(a)	10(b)	11	12	13	14	
189	Shri Chelabhai Mashroo		3/2+4P Plot-21	i.e.	1344.00													
190	Shri Gayalprasad	С	918 3/2+4P	173	856.00	20544	20544	269	892	21408	21408	26983	26983	+864	5575	2787.50	-	
	Lalitprasad Pandit	с	Plot-22 919	174	603.00	13567.50	13567.50	270	603	13567.50	13567.50	16733.25	16733.25	-	3165.75	1582.88	-	
191	Shri Karsanbhai Amibhai Rabari	С	3/2+4P Plot-23 920 To 929	175	573.00	13179	13179	271	567	13041	13041	16584.75	16584.75	-138	3543.75	1771.88	-	
192	1.Shri Shivbalak Gaurishankar Pandit 2.Shri Kanaiyalal Gaurishankar Pandit	с	3/2+4P Plot-18P 876 To 887	176	315	7245	7245	272	315	7245	7245	9213.75	9213.75	-	1968.75	984.37	· -	
193	Shri Harjibhai Amibhai Rayaka Encumberances :- State Bank of Saurastra Surat Br.	С	3/2+4P Plot-17 To 18P 875	177	1292.00	30362	30362 500 30862	273 (S)	1121	26343.50	26343.50	33349.75	33349.75	-4518.50	7006.25	3503.13		
194	Shri Sumantrai Khandubhai Desai	С	3/2+4P Plot-44P 953 To 971	178	2347.00	56328	56328	274	2343	56232	56232	73218.75	73218.75	-96	16986.75	8493.37	· -	
195	Shri Varvabhai Kursibhai Rabari Encumberances :- State Bank of Saurastra Surat Branch	С	3/2+4P Plot-39P 972 To 982	179	401.00	8020	8020 250 8270	276 (S)	388	7760	7760	9797	9797	-510	2037	1018.50) -	
196	Shri Nathubhai Devajibhai Rabari	с	3/2+4P Plot-39P 983 To 990	180	317.00	7132.5	7132.50 500.00 7632.50		295	6637.50	6637.50	8186.25	8186.25	-995	1548.75	774.38	-	
197 (a) (b)	1- Bharatkumar Ratilal Chapatwala Bai Kapilaben Wd/o Ratilal Narndas as a mother and Guardian of Minors :- Bhupendra Ratilal	с	3/2+4P Plot-38 991	181	132.19	11970	11970 50 12020	278	482	10845	10845	13375.5	13375.5	-1175	2530.5	1265.25	-	
(c)	Chapatwala Bai Kapila Wd/o Ratilal Narandas 2- Shri Shivabhai Sukabhai Ahir	С	992		400.20 532.39 i.e. 532.00													
198	Shri Govanbhai Somabhai Ahir	С	3/2+4P Plot-37P 993 To 1000	182	259	5827.5	5827.5	279	232	5220	5220	6438	6438	-607.5	1218	609	-	



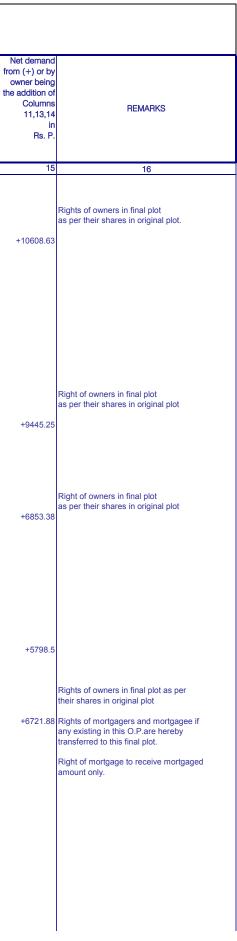
							F	INAL TO	WN PLANNIN REDISTRIB	G SCHEME	Rule 21 &	35)		A)				
					Origir	nal Plot	N RUPEES				L PLOT	N RUPEES		Contribution(+) compen	Increment (section 78)	Contribution (Section 79) 50	Addition to (+) or deduction	
						VALUE II	N RUPEES			Undev			reloped	sation(-)	Column 10(a)	% of Column	from (-)	0
Case No.	NAME OF OWNER	Tenure	City/R Survey Number	Number	Area in sq.Mtr.	Without reference to value of Structures in Rs. P.	Inclusive of Structures in Rs.P.	Number	Area in sq.Mtr.	Without reference to value of Structures in Rs. P.	Inclusive of Structures in Rs. P.	Without reference to value of Structures in Rs. P.	Rs. P.	(section 80) Column 9(b) minus Column 6(b)	minus Column 9(a) in Rs. P.	12	Contribution to be made under other sections in Rs. P.	r
1	2	3	3(a)	4	5	6(a)	6(b)	7	8	9(a)	9(b)	10(a)	10(b)	11	12	13	14	
199	(A) 1.Shri Joitaram Maganlal Patel 2.Shri Dwarkadas Joitaram Patel 3.Shri Joitaram Jethalal	С	3/2+4P Plot-36P 37P 1002/A	183	304.26	11484	11484 332 11816	280 (FGT)	478	10516	10516	13025.5	13025.5	-1300	2509.5	1254.75	j -	
	Encumberances :- The Surat Peoples Co.Op. Bank Ltd. (B) Shri Joitaram Jethalal Patel	С	1002/0		73.18													
	Encumberances :- The Surat Peoples Co.Op. Bank Ltd. (C)	C	1002/B		73.18													
	Shri Joitaram Maganlal Patel	С	1002/C		71.24													
	Encumberances :- The Surat Peoples Co.Op. Bank Ltd. (D)																	
	Shri Dwarkadas Joitaram Patel Encumberances :- The Surat Peoples Co.Op. Bank Ltd.	С	1002/D		73.18 521.86 i.e. 522.00	-												
200			3/2+4P Plot-36P															
	1.Shri Nagardas Dahyabhai 2.Shri Bhagwandas Chhaganlal Tadiwala 3.Shri Manchharam	C C C	1003 1004 1005	184	79.3 90.75 85.25		2 7502	281	313	6886	6886	8529.25	8529.25	-616	1643.25	821.63	5 -	
	Kacharabhai Kundianawala Shri Jekorbhai Chhotubhai Bhandari Narmadaben Shankarlal Bhandari																	
	4.Hasumatiben Ganpatrai Sushilaben Nathubhai	С	1006		85.25 340.55 i.e 341.00													
201	1.Ambaben Wd/o Hiralal Morarbhai 2.Shri Navnitlal Hiralal 3.Shri Shankarlal Hiralal 4.Shri Balubhai Hiralal 5.Shri Vasantlal Hiralal 6.Lalitaben D/o Hiralal Morarbhai	С	3/2+4P Plot-41 1007 To 1015	185	424	9328		282 (T)	392	8624	8624	10682	10682	-744	2058	1029) -	
202	Shri Hokabhai Amibhai Rabari Encumberaaaances :- State Bank of Saurastra Surat Branch	С	3/2+4P Plot-42 1016 To 1021	186	644	14168		283 (ST)	594	13068	13068	16186.5	16186.5	-1670	3118.5	1559.25	; -	
203	Smt.Lalitaben Wf/o Dhanjibhai Desaibhai Patel		3/2+4P Plot-43															
		С	1022	187	338	7436	õ 7436	284	331	7282	7282	9019.75	9019.75	-154	1737.75	868.88	6 -	

to (+) uction (-) ition to e under ections P.	Net demand from (+) or by owner being the addition of Columns 11,13,14 in Rs. P.	REMARKS
ŀ	15	16
	-45.25	1.Rights owners in final plot, as per their shares in original plot
		 Right of mortgager and mortgaged, it any existing in this O.P.are hereby transferred to this final plot.
		 Right of mortgage toreceive mortgaged amount only.
		4.Rs.332/- allowed for shifting the wire-fencing, gate and compensation for trees.
		Rights of owners in final plot, as per their shares in original plot
		Rights of owners in final plot, as per their shares in original plot Rs.40/- allowed as a compensation of a tree.
	-110.75	 Rights of mortgager and mortgaged if any existing in the O.P.are hereby transferred to this final plot. Right of mortgage to receive mortgaged amount only. Rs.570/- allowed as a compensation of structure and a tree.
	+714.88	


							F	INAL TO	WN PLANNIN REDISTRIB	G SCHEME (See UTION AND	e Rule 21 & Control Rule 21 &	35)		(A)				
					Origin	nal Plot	N RUPEES		1	FIN/		N RUPEES		Contribution(+) compen	Increment (section 78)	Contribution (Section 79) 50	Addition to (+) or deduction	fro
						VALUE II	NHUPEES			Undev			eloped	sation(-)	Column 10(a)		from (-)	
Case No.	NAME OF OWNER	Tenure	City/R Survey Number	Number	Area in sq.Mtr.	Without reference to value of Structures in Rs. P.	Inclusive of Structures in Rs.P.	Number	Area in sq.Mtr.	Without reference to value of Structures in Rs. P.	Inclusive of Structures in Rs. P.	Without reference to value of Structures in Rs. P.	Inclusive of Structures in Rs. P.	(section 80) Column 9(b) minus Column 6(b)	minus Column 9(a) in Rs. P.		Contribution to be made under other sections in Rs. P.	r
1	2	3	3(a)	4	5	6(a)	6(b)	7	8	9(a)	9(b)	10(a)	10(b)	11	12	13	14	
204	Shri Shantilal Durlabhbhai Reshmwala	С	3/2+4P Plot-48P 1023 To 1036	188	335	7370	0 7370 1600 8970	285 (S) 38	175 135 310	1215	1215	2058.75	2058.75	5	5 1762.5	881.25	i -	
205/1	Shri Deneshchandra Amrutlal Dhamanwala Encumberances :- State Bank of India, Surat Branch for CTS No.930 to 941 other rights. The Surat Electricity Co. Ltd. in CTS No.1037	С	5/1/P 5/2+6 Khadi 930 To 941 1037 & 1038 952	189/A	17625	370125	5 370125 4210 374335		15311	321531	321531	432535.75	432535.75	5 -52804	111004.75	55502.37	-	
205/2	2 Shri Somabhai Kalyanji Rathod	С	5/1/P 942 To 951	189/B	331	7613	3 7613	275	321	7383	7383	9068.25	9068.25	5 -230) 1685.25	842.63	-	
206	1.Shri Vasudev Penubhai 2.Shri Natvarlal Penubhai	С	32/P Plot-11 <u>Hissa-8</u> 1039	190	1224	26928	3 26928	287	1055	23210	23210	30858.75	30858.75	i -3718	3 7648.75	3824.38	3 -	
207	1.Shri Chandrakant Penubhai 2.Shri Devidas Penubhai	С	32/P Plot-10 Hissa-9 1040	191	1074	23628	23628 135 23763	288	872	19184	19184	24198	24198	-4579	5014	- 2507	-	
208	Shri Penubhai Parsottamdas Shri Shivdas Penubhai New Holder :- Chandrakant Penubhai & Mahendra Ratilal are as Trustees of Satsang Bhavan Public & Cheretable Trust.	С	32/P Plot-9 <u>Hissa-10</u> 1041 To 1042	192	1322.96 123.93 1446.89 i.e. 1447.00		31834 140 31974		1311	28842	28842	36380.25	36380.25	5 -3132	2 7538.25	3769.12	2 -	
209	Shri Penubhai Parsottamdas Mahatma	С	32/P Plot-1-2 Hissa-7 1043	193	4488	89760) 89760	290	4749	94980	94980	124661.25	124661.25	5 +5220.00) 29681.25	14840.63	3 -	




							F	INAL TO	WN PLANNIN REDISTRIB	G SCHEME	e Rule 21 &	35)		A)				
					Origir	nal Plot			-		AL PLOT			Contribution(Increment	Contribution	Addition to (+)	
						VALUE IN	N RUPEES	-		Lindev	VALUE II reloped	N RUPEES	eloped	+) compen sation(-)	(section 78) Column 10(a)	(Section 79) 50 % of Column	or deduction from (-)	fron O\
Case No.	NAME OF OWNER	Tenure	City/R Survey Number	, Number	Area in sq.Mtr.	Without reference to value of Structures in Rs. P.	Inclusive of Structures in Rs.P.	Number	Area in sq.Mtr.	Without reference to value of Structures in Rs. P.	Inclusive of Structures in Rs. P.	Without reference to value of Structures in Rs. P.	Inclusive of Structures in Rs. P.	(section 80) Column 9(b) minus Column 6(b)	minus Column 9(a) in Rs. P.	12		the
1	2	3	3(a)	4	5	6(a)	6(b)	7	8	9(a)	9(b)	10(a)	10(b)	11	12	13	14	
210	 Shri Shivdas Panubhai New Holder :- Vitthalben Jagivandas Parsanben Vithaldas Shri Natvarlal Chandulal Shri Jayantilal Chandulal Balvantrai Chandulal 	с	32/P Plot-3 <u>Hissa-6</u> 1044	194	2177	41363	41363	291	2349	44631	44631	59312.25	59312.25	+3268.00) 14681.25	7340.63	-	
	 Pensukhlal Chandulal Kantilal Chandulal Bhogilal Chandulal Deartners of M/s. Gautam Treders. Rasiklal Keshavlal Partners of M/s. Umiya Textiles Maneklal Ambaram 																	
211	1.Shri Devidas Penubhai New Holder :- 2.Shri Jayantilal Chhotalal Manharlal Chhotalal Jariwala	С	32/P Plot-5 Hissa-5 1045	195	2095	39805	39805	292	2226	42294	42294	56206.5	56206.5	+2489.00	13912.5	6956.25	-	
212	1.Shri Chandrakant Penubhai Mahatma 2.Partners of Suresh Twisting & Warping Works Firm Surat's are Shri Parbhuram Shankardas Patel Shri Amrutlal Shankardas Patel.	с	32/P Plot-4 1046 1050 To 1063 1047 To 1049	196	G.T. 2363 2235 128 2363	5	, 44897	. 293	2339	44441	44441	59059.75	59059.75	-456	3 14618.75	7309.38	-	
213	Shri Vasudev Penubhai	С	32/P Plot-6 <u>Hissa-2</u> 1064	197	2252	. 42788	3 42788	294	2196	41724	41724	55449	55449	-1064	13725	6862.5	-	
214	1- (a)Shri Dhansukhlal Keshavram (b)Shri Chandrakant Keshavram Encumberances :- The Surat Peoples Co.Op. Bank Ltd.	С	32/P Plot-7 <u>Hissa-3</u> 1065	198	G.T. 2151.00 187.92		40869	295	2151	40869	40869	54312.75	54312.75	-	13443.75	6721.88	-	
	2-	С	1066		84.39													1
	Shri Maganlal Gulabchand 3- Shri Amrutlal Alies Chhaganlal Rangildas Shri Jekishandas Rangildas Shri Shantlial Rangildas Shri Narmdaben Rangildas Shri Rasiklal Rangildas Shri Navinchandra Rangildas Shri Dhansukhlal Rangildas	С	1067		85.26													
	4- Partners of M/s. Bhogilal & Bros Firm Shri Jayantilal Vajubhai Shri Bhogilal Vajubhai	C	1068		84.39													



							F	INAL TO	WN PLANNIN REDISTRIB	G SCHEME (See	RM - F SURAT NO.(Rule 21 & 3 VALUATION	35)		A)				
					Origin	al Plot	N RUPEES				AL PLOT	I RUPEES		Contribution(+) compen	Increment (section 78)	Contribution (Section 79) 50	Addition to (+) or deduction	fro
						VALUE IN	NHUPEES	-		Undev			eloped	sation(-)	Column 10(a)	% of Column	from (-)	0
Case No.	NAME OF OWNER	Tenure	City/R Survey Number	Number	Area in sq.Mtr.	Without reference to value of Structures in Rs. P.	Inclusive of Structures in Rs.P.	Number	Area in sq.Mtr.	Without reference to value of Structures in Rs. P.	Inclusive of Structures in Rs. P.	Without reference to value of Structures in Rs. P.	Inclusive of Structures in Rs. P.	(section 80) Column 9(b) minus Column 6(b)	minus Column 9(a) in Rs. P.	12	Contribution to be made under other sections in Rs. P.	r
1	2	3	3(a)	4	5	6(a)	6(b)	7	8	9(a)	9(b)	10(a)	10(b)	11	12	13	14	
	5- Shri Fulchanddas Chunilal Shri Jayantilal Fulchanddas Shri Jashvantilal Fulchanddas Shri Arvindlal Fulchanddas Shri Shashikant Fulchanddas Encumberance :- The Surat People Co.Op. Bank Ltd. 6- Shri Natvarlal Penubhai	С	1069		85.26													
	Mahatma 7-	С	1070 To 1072 1075		1038.09													
	Shri Kantilal Bhikhusha Khatri Shri Sitaram Bhikhusha Khatri Shri Krishandas Bhikhusha Khatri &-	С	1073 & 1074		365.93													
	Partners of M/s. Rangildas Keshavram Firm Amrutlal & Alias Shri Chhagandas Rangildas Shri Jekishandas Rangildas Shri Shantilal Rangildas Shri Narmdaben Rangildas Shri Rasiklal Rangildas Shri Navinchandra Rangildas	С	1076 & 1077		365.93 - 2151.25 i.e. 2151													
215	1.Shri Penubhai Parsottamdas 2.Shir Natvarlal Penubhai 3.Shri Vasudev Penubhai 4.Shri Chandrakant Penubhai 5.Shivdas Penubhai 6.Devidas Penubhai	С	32/P Plot-8 <u>Hissa-1</u> 1078	199	3338	63422	: 63422	296	3289	62491	62491	83047.25	83047.25	-931	20556.25	10278.18	3 -	
	Lessee :- The Surat Electricity Co.Ltd. 40.63 sq.mt.of land for 50 years from 9.9.'76																	
216	1.Shri Shantilal Umedram Jariwala 2.Shri Ratilal Umedram Jariwala	с	33/1/P 454	200	1302	27342	27342 1010 28352		1104	23184	23184	31188	31188	-5168	8004	4002	2 -	
217	1.Shri Balvantrai Bhagwandas 2.Shri Jamiyatram Bhagwandas 3.Shri Hiralal Bhagwandas 4.Shri Navinchandra Bhagwandas Jariwala	С	33/1/P 453	201	1342	28182	: 28182	298	1342	28182	28182	35227.5	35227.5	-	7045.5	3522.75	; -	
218	1.Shri Manharlal Umedram 2.Shri Navinchandra Umedram 3.Shri Yashvantlal Shantilal	С	33/1/P 452/A	202/1	748	15708	15708	299	748	15708	15708	19635	19635	-	3927	1963.5	; -	
219	1.Shri Ratilal Chhotubhai Kadiwala 2.Shri Ramanlal Chhotubhai Kadiwala 3.Shri Umedbhai Chhotubhai Kadiwala Other Rights : Gauriben wd/o Balvant	С	33/1/P 451	203	4365.9	103224	103224	300	4654	102388	102388	131475.5	131475.5	-836	29087.5	14543.75	j -	

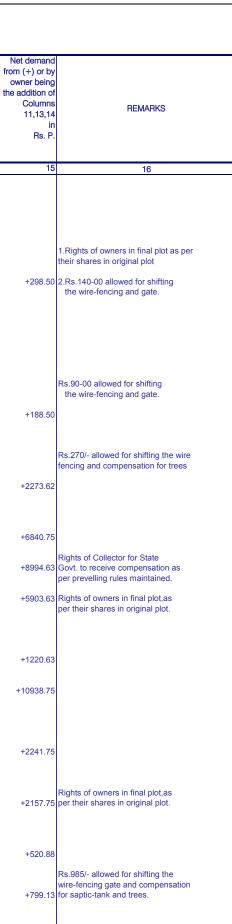


							F	INAL TO	WN PLANNIN REDISTRIB	G SCHEME (See UTION AND	e Rule 21 & 3	35)						
					Origir	nal Plot	N RUPEES			FINA		N RUPEES		Contribution(+) compen	Increment (section 78)	Contribution (Section 79) 50	Addition to (+) or deduction) N froi
						WALCE II		1		Undev	reloped		eloped	sation(-)	Column 10(a)	% of Column	from (-)	0
Case No.	NAME OF OWNER	Tenure	City/R Survey Number	Number	Area in sq.Mtr.	Without reference to value of Structures in Rs. P.	Inclusive of Structures in Rs.P.	Number	Area in sq.Mtr.	Without reference to value of Structures in Rs. P.	Inclusive of Structures in Rs. P.	Without reference to value of Structures in Rs. P.	Inclusive of Structures in Rs. P.	(section 80) Column 9(b) minus Column 6(b)	minus Column 9(a) in Rs. P.		Contribution to be made under other sections in Rs. P.	r
1	2	3	3(a)	4	5	6(a)	6(b)	7	8	9(a)	9(b)	10(a)	10(b)	11	12	13	14	
	Chhotubhai Kadiwala (Up to life) (2) New Holder :- Shri Ratilal Chhotubhai Kadiwala Shri Ramanlal Chhotubhai Kadiwala	С	31/1/P Plot-6/P 452/P	202/2	326.53 4692.42 i.e. 4692.00													
220	Shri Bhagwandas Bhukhandas Jariwala		33/1/P Plot-1 456	204	6756	155388	155388	301	7056	162288	162288	213444	213444	+6900.00	51156	25578	5 -	
221	Shri Surat Electricity Co.	С	33/1/P Plot-2/P 446	205	350	6300) 6300 216 6516	302 (F)	341	6138	6138	7928.25	7928.25	-378	1790.25	895.13	5 -	
222	Shri Jayvadan Bhagwandas Jariwala		33/1/P Plot-2/P 447	206	1476	26568	3 26568	303	1387	24966	24966	32247.75	32247.75	-1602	. 7281.75	3640.88	3 -	
223/1	1.Shri Dalpatram Gulabdas 2.Shri Dalsukhram Gulabdas 3.Shri Kantilal Gulabdas 4.Shri Kanchanlal Gulabdas	с	33/1/P 448	207/1	1064	19684	19684	304	1064	19684	19684	25270	25270	-	5586	2793	5 -	
223/2	New Holder :- 1.Shri Chhotalal Gokaldas Zaveri 2.Shri Bhogilal Krishnaram 3.Shri Sanmukhlal Krishnaram	С	33/1/P 449	207/2	1671	30913.5	5 30913.5	305	1671	30913.5	30913.5	39686.25	39686.25	-	8772.75	4386.38	5 -	
224	1.Shri Chandulal Jekishandas 2.Sundarlal Jekishandas 3.Shri Hasmukhlal Jekishandas 4.Shri Balvantrai Hojiwala	С	33/1/P 450	208	3839	69102		306 (FGT)	3641	65538	65538	91935.25	91935.25	-4290	26397.25	13198.63	5 -	
225	Shri Chimanlal Kalidas	С	30/P Block-1 Plot-4 1121	209	1192	23840.00	23840 744.00 24584.00		1243.00	24860.00	24860.00	34493.25	34493.25	+276.00	9663.25	4816.62	2 -	
226	Shri Nanubhai Kalidas	С	30/P Block-1 Plot-3 1120	210	1199	23980) 23980 240 24220		1107	22140	22140	29612.25	29612.25	-2080	7472.25	3736.12	2 -	
227	New Holder :- 1.Shri Vasantlal Balubhai 2.Shri Ishwarlal Balubhai 3.Shri Vrajlal Balubhai 4.Shri Ashokkumar Balubhai 5.Shri Sanmukhlal Balubhai	С	30/P Block-1 Plot-2 1119	211	1273	25460			1294	25880	25880	32673.5	32673.5	+210.00	6793.5	3396.75	j -	
228	Shri Jaykishandas Kalidas		30/P Block-1															



							FI	INAL TO	WN PLANNING	SCHEME	RM - F SURAT NO.(Rule 21 & 3		HATODAR	RA)					
									REDISTRIBU	JTION AND	VALUATION		т						
					Origin	al Plot VALUE IN	RUPEES			FINA	L PLOT VALUE IN	I RUPEES		Contribution(+) compen	Increment (section 78)	Contribution (Section 79) 50		Net demand from (+) or by	
Case No.	NAME OF OWNER	Tenure	City/R Survey Number	Number	Area in sq.Mtr.	Without reference to value of	Inclusive of Structures	Number	Area in sq.Mtr.	Undeve Without reference to value of Structures in		Develo Without	pped Inclusive of Structures in Rs. P.	sation(-) (section 80)	Column 10(a) minus Column 9(a)	% of Column		owner being the addition of Columns 11,13,14 in	REMARKS
						Structures in Rs. P.	in Rs.P.			Rs. P.	in Rs. P.	Rs. P.					Rs. P.	Rs. P.	
1	2	3	3(a)	4	5	6(a)	6(b)	7	8	9(a)	9(b)	10(a)	10(b)	11	12	13	14	15	16
-	L		Plot-1		-		- (-)			- (-7									10
		С	1118	212	1351	27020	27020	310	1387	27740	27740	35021.75	35021.75	5 +720.00	7281.75	3640.88	5 -	+4360.88	
229	1.Shri Arvindlal Babubhai 2.Shri Navinchandra Babubhai 3.Shri Mahendrakumar Babubhai	С	30/P 1117	213	874	17480	17480	311	898	17960	17960	22674.5	22674.5	5 +480.00	4714.5	2357.25	; -		Rights of owners in final plot as per their shares in original plot
230	4.Shri Vasantbhai Babubhai Trustees of Dandiwalal Hanumanji Mandir Trust :- 1.Shri Pandit Jayarandasji Guru Damodardasji 2.Shri Hiralal Govindram Tailor 3.Shri Ratilal Narandas	с	31 1089 To 1116	214	3103	74472	74472 7427 81899	312 (SWT)	806 1613 2419	19344 38712 58056	19344 38712 58056	25187.5 38712 63899.5	25187.5 38712 63899.5	2	5843.5	2921.75	i -		(I)2/3rd area used as relegious purpose exempted from incremental contributions. (II)Rs.7427/- allowed as a compensation for structure, Well & Trees.
	Sorthia 4.Shri Amrutlal Harilal Gonawala 5.Shri Madanlal Parbhuram Bunki 6.Shri Shivbalak Gauri- shankar Pandit																		
231	Partner of Shri D.P.Auto Works 1.Shri Girishchandra Khandubhai Desai 2.Shri Jetendra Hiralal Patel 3.Shri Rajan Narendra Khansaheb	С	30 Block-2 Plot-1 1130	215	870.00	19140	19140 400 19540	313 (F)	805	17710	17710	22338.75	22338.75	5 -1830	4628.75	2314.38	5	+484.38	1.Rights of owners in final plot as per their shares in original plot 2.Rs.400/- allowed for shifting the wire-fencing
232	Shri Harilal Maganlal Gatorwala	С	Block-2 Plot-2 1129	216	413.00	8260	8260 140 8400	314 (FG)	400	8000	8000	10100	10100	0 -400	2100	1050) -		Rs.140/- allowed for shifting the wire-fencing and gate.
233	Shri Parsottamdas Bechardas Gatorwala	с	30/P Block-2 Plot-3 1128	217	418.00	8360	8360 90 8450		402	8040	8040	10150.50	10150.50	0 -410	2110.50	1055.25	j -	+645.25	Rs.90-00 allowed for shifting the wire fencing
234	1.Shri Mohanlal Bechardas 2.Shri Nanabhai Bechardas	c c	30/P Plot-4 1127/A 1127/B	218 i.e.	209.91 209.91 419.82 420.00	8400	8400	316	410	8200	8200	10352.50	10352.50	0 -200	2152.50	1076.25	i -	+876.25	Rights of owners in final plot as per their shares in original plot
	Partner of M/s. Jekishandas Ambaran Firm 1.Shri Chandulal Uttamram 2.Shri Amrutlal Uttamram 3.Shri Hiralal Jekishandas 4.Shri Ramanlal Hiralal	с	30/P Block-2 Plot-5 1126	219	418	8360	8360 140 8500	(FG)	394	7880	7880	9948.50	9948.50	0 -620	2068.50	1034.25	i -	+414.25	 Rights of owners in final plot as per their shares in original plot Rs.140-00 allowed for shifting the wire-fencing and gate.

							FI	NAL TO	WN PLANNIN REDISTRIB	G SCHEME	Rule 21 & 3	35)		A)				
					Origin	al Plot VALUE IN				FINA		N RUPEES		Contribution(+) compen	Increment (section 78)	Contribution (Section 79) 50	Addition to (+) or deduction	froi
						VALUE IN	THOPELS			Undeve			eloped	sation(-)	Column 10(a)	% of Column	from (-)	0
Case No.	NAME OF OWNER	Tenure	City/R Survey Number	Number	Area in sq.Mtr.	Without reference to value of Structures in Rs. P.	Inclusive of Structures in Rs.P.	Number	Area in sq.Mtr.	Without reference to value of Structures in Rs. P.	Inclusive of Structures in Rs. P.	Without reference to value of Structures in Rs. P.	Inclusive of Structures in Rs. P.	(section 80) Column 9(b) minus Column 6(b)	minus Column 9(a) in Rs. P.	12	Contribution to be made under other sections in Rs. P.	r
1	2	3	3(a)	4	5	6(a)	6(b)	7	8	9(a)	9(b)	10(a)	10(b)	11	12	13	14	
236	Partner of M/s. Jekishandas Ambaran Firm 1.Shri Chandulal Uttamram 2.Shri Amrutlal Uttamram 3.Shri Hiralal Jekishandas 4.Shri Ramanlal Hiralal	С	30/P Block-2 Plot-5 1125	220	417	8340	8340 140 8480		388	7760	7760	9797	9797	-720	2037	1018.5	-	
237	Shri Manilal Manchharam	С	30/P Block-2 Plot-7 1124	221	425	8500	8500 90 8590	319 (F)	388	7760	7760	9797	9797	-830	2037	1018.5	-	
238	Shri Dahyabhai Manchharam Bhandari	С	30/P Block-2 Plot-8+9 1123	222	788	15760	15760 270 16030		809	16180	16180	20427.25	20427.25	+150.00	4247.25	2123.62		
239	Shri Jekishandas Chunilal	С	33/1/P 441	223	2606	42999	42999	321	2606	42999	42999	56680.5	56680.5	-	13681.5	6840.75	j -	
240/1	Shri Naranbhai Kalidas	NEW	33/1/P 445	224/A	3196	57528	57528	324	3149	56682	56682	76363.25	76363.25	-846	19681.25	9840.63	-	
	Shri Somabhai Bhagwandas Shri Parbhubhai Bhagwandas Shri Bhailalbhai Bhagwandas Shri Sundarlal Bhagwandas Shri Jayantilal Bhagwandas Shri Uttamram Bhagwandas	С	33/1/P 443	224/B	2249	38233	38233	322	2249	38233	38233	50040.25	50040.25	-	11807.25	5903.63	-	
240/3	Shri Shantilal Kalyandas	С	444	224/C	465	7905	7905	323	465	7905	7905	10346.25	10346.25	-	2441.25	1220.63	-	
241	Shri Jerambhai Kalidas	С	33/P 437	225	3568	64224	64224	325	3558	64044	64044	86281.5	86281.5	-180	22237.5	11118.75	-	
242	Shri Babubhai Kikabhai Sorathia	С	33/1/P 438	226	854	14518	14518	326	854	14518	14518	19001.5	19001.5	-	4483.5	2241.75	i -	
243	Shri Rameshchandra Pranjivandas Shri Shambhulal Velwanwala	С	33/1/P 439	227	822	13974	13974	327	822	13974	13974	18289.5	18289.5	-	4315.5	2157.75	-	
244	Shri Pranlal Chhotalal	С	33/1/P Plot-2 440	228	333	5661	5661	328	315	5355	5355	7008.75	7008.75	-306	1653.75	826.88	-	
245	Smt.Umiyaben Dahyabhai Barmawala	С	33/1/P Plot-7 430	229	616	10472	10472 985 11457		609	10353	10353	14159.25	14159.25	-1104	3806.25	1903.13	-	




							F	INAL TO	WN PLANNIN REDISTRIB	G SCHEME (See UTION AND	Rule 21 & 3	35)						
					Origir	nal Plot VALUE IN	N RUPEES			FINA		N RUPEES		Contribution(+) compen	Increment (section 78)	Contribution (Section 79) 50	Addition to (+) or deduction	
								1		Undev			eloped	sation(-)	Column 10(a)	% of Column	from (-)	c
Case No.	NAME OF OWNER	Tenure	City/R Survey Number	Number	Area in sq.Mtr.	Without reference to value of Structures in Rs. P.	Inclusive of Structures in Rs.P.	Number	Area in sq.Mtr.	Without reference to value of Structures in Rs. P.	Inclusive of Structures in Rs. P.	Without reference to value of Structures in Rs. P.	Inclusive of Structures in Rs. P.	(section 80) Column 9(b) minus Column 6(b)	minus Column 9(a) in Rs. P.	12	Contribution to be made under other sections in Rs. P.	r
1	2	3	3(a)	4	5	6(a)	6(b)	7	8	9(a)	9(b)	10(a)	10(b)	11	12	13	14	
246	1.Shri Amrutlal Sundarlal Jariwala 2.Shri Chandrakant	С	33/1/P Plot-6 431	230	894	15198	15198	3 330	854	14518	14518	19001.5	19001.5	-965	4483.5	2241.75	-	
247	Sundarlal Jariwala Shri Motiram Kuberdas Jariwala	С	33/1/P Plot-5 432	231	2068	35156	285 15483 35156 832	(FGT) 3 3 3 3 3 3 3 3 1 (FGT)	1970	33490	33490	43832.5	43832.5	-2498	10342.5	5171.25	-	
248	1.Shri Vasantlal Motiram Choksi 2.Shri Ramanlal Tribhovandas Sorathia 3.Narmadagauri wd/o Manilal Maganlal Shah 4.Shri Shashikant Manilal	С	33/1/P Plot-4 433	232	1533	26061	35988 26061 368 26425	332 (FT)	1437	24429	24429	31973.25	31973.25	-2000	7544.25	3772.13	-	
249	Shah Shah Shah 5.Shri Kiritkumar Manilal Shah 6.Shri Akshaykumar Manilal Shah 7.Shri Thakordas Tribhovandas Meheta Shri Jekishandas Shri Jekishandas Shri Hiralal Tribhovandas Shri Hiralal Tribhovandas Shri Chhaganlal Tribhovandas Sorathia Encumberances :- The Surat People Co.Op. Bank Ltd.	с	33/1/P Plot-3 434	233	2277	38709	38705 1138 (FGT) - 39847		2161	36737	36737	48082.25	48082.25	-3110	11345.25	5672.63	-	
250	Shri Dhirajlal Chhaganlal Shri Gulabdas Chhaganlal Shri Harilal Chhaganlal Shri Popatlal Chhaganlal	С	33/2P Plot-2 435	234	885	15930		(FGT)	844	15192	15192	18779	18779	-908	3587	1793.5	-	
251	Shri Jekishandas Aditram Jariwala	С	33/2P Plot-1 436	235	3858	69444) (F)	3702	66636	66636	89773.5	89773.5	-3108	23137.5	11568.75	-	

Net demand rom (+) or by owner being te addition of Columns 11,13,14 in Rs. P.	REMARKS
15	16
+1276.75 +2673.25	Rights of owners in final plot, as per their shares in original plot. Rs.285/- allowed for shifting the wire-fencing and compensaion for trees. Rs.832/- allowed for shifting the wire-fencing.gate and compensaion for trees.
+1772.13	 Rights of owners in final plot, as per their shares in original plot Rs.368/- allowed for shifting the wire-fencing and compensation for. trees
+2562.63	 Rights of owners in final plot, as per their shares in original plot Rights of mortgager and mortgagee if any existing in this O.P. are hereby transferred to this final plot Right of mortgage to receive mortagaged amount only. RS.1138/- allowed for shifting the wire-fencing.gate and compensation for trees.
+885.5	 Rights of owners in final plot, as per their shares in original plot Rs.170/- allowed for shifting the wire-fencing,gate and compensation for trees
+8460.75	Rs.300/- allowed for shifting the wire-fencing


							F	INAL TO	WN PLANNIN REDISTRIB	G SCHEME	Rule 21 &	35)		A)				
					Origir	nal Plot					L PLOT			Contribution(Increment	Contribution	Addition to (+)	
						VALUE IN	N RUPEES	-		Undev		N RUPEES Dev	eloped	+) compen sation(-)	(section 78) Column 10(a)	(Section 79) 50 % of Column	or deduction from (-)	fron
Case No.	NAME OF OWNER	Tenure	City/R Survey Number	Number	Area in sq.Mtr.	Without reference to value of Structures in Rs. P.	Inclusive of Structures in Rs.P.	Number	Area in sq.Mtr.	Without reference to value of Structures in Rs. P.	Inclusive of Structures in Rs. P.	Without reference to value of Structures in Rs. P.	Inclusive of Structures in Rs. P.	(section 80) Column 9(b) minus Column 6(b)	minus Column 9(a) in Rs. P.		Contribution to be made under other sections in Rs. P.	
1	2	3	3(a)	4	5	6(a)	6(b)	7	8	9(a)	9(b)	10(a)	10(b)	11	12	13	14	
252	1.Shri Ratilal Dahyabhai Bordiwala 2.Shri Govindbhai Dahyabhai Bordiwala 3.Virsukhbhai Dahyabhai Bordiwala 4.Shri Shantilal Dahyabhai Bordiwala	с	33/2P Plot-15 421	236	1970	34475	34475 590 35065		1865	32637.5	32637.5	42428.75	42428.75	-2427.5	9791.25	5 4895.63	-	
253	Shri Bhupatrai Mansukhlal Rashiwala	С	33/2P Plot-14 422	237	1223	20791	20791 280 21071	337 (FGT)	1175	19975	19975	26143.75	26143.75	-1096	6168.75	5 3084.38	5 -	
254	1.Shri Kantilal Sunderalal 2.Shri Balvantrai Sunderalal 3.Shri Ishwarlal Sunderlal 4.Shri Sanmukhlal Sunderlal 5.Rameshchandra Sunderlal Dhamanwala	С	33/2P Plot-13 423	238	1653	28101	28101 454 28555		1564	26588	26588	34799	34799	-1967	8211	4105.5	j -	
255	Shri Bhogilal Narbheram Shri Ramanlal Narbheram Shri Balvantrai Narbheram	с	33/2P Plot-12 424	239	1669	28373	28373 562 28935		1590	27030	27030	35377.5	35377.5	-1905	8347.5	5 4173.75	5 -	
256	Shri Kanchanlal Gulabbhai Shri Indravadan Gulabdas Shri Bhupendra Gulabdas Jariwala	с	33/2P Plot-11 425	240	834	14178	14178 152 14330		806	13702	13702	17933.5	17933.5	-628	4231.5	5 2115.75	i -	
257	Shri Chandrakant Chunilal Vakharia New Holders :- 1.Smt.Jashvantiben Manharlal Vakharia 2.Shri Aswinkumar Manharlal Vakharia 3.Shri Niranjan Manharlal Vakharia 4.Shri Rajendra Manharlal Vakharia 5.Shri Paduman Manharlal Vakharia 6.Shri Maheshchandra Manharlal Vakharia 7.Hansaben	С	33/2P Plot-10 426	241	1169	19873		3 341 8 (F)	1107	18819	18819	24630.75	24630.75	-1192	5811.75	5 2905.88	3 -	
258	Manharlal Vakharia Shri Parsotam Himatram Bughnathwala	с	33/2P Plot-9 427	242	860	14620) 342 2 (FGT)	808	13736	13736	17978	17978	-1066	4242	2 2121	-	
259	New Holder :- Partners of Patel Bros. Astate Agency :- 1.Shri Champaklal Girdharlal Patel 2.Shri Ishwarlal Girdharlal Patel 3.Shri Natwarlal Girdharlal Patel	С	33/2P Plot-8 428	243	1205	20485	20485	5 343	1088	18496	18496	24208	24208	-1989	5712	2 2856	-	

Net demand rom (+) or by owner being he addition of Columns 11,13,14 in Rs. P.	REMARKS
15	16
+2468.13	 Rights of owners in final plot, as per their shares in original plot Rs.590/- allowed for shifting the wire-fencing and gate
+1988.38	Rs.280/- allowed for shifting the wire- fencing gate and compensation for trees.
+2138.5	1.Rights of owners in final plot, as per their shares in original plot Rs.454/- allowed for shifting the wire- fencing gate
+2268.75	 Rights of owners in final plot, as per their shares in original plot Rs.562/- allowed for shifting the wire-fencing and gate and
+1487.75	compensation for trees. 1.Rights of owners in final plot, as per their shares in original plot 2.Rs.152/- allowed for shifting the wire-fencing and gate
+1713.88	 Rights of owners in final plot, as per their shares in original plot Rs.138/- allowed for shifting the wire-fencing and gate
+1055 +867	Rs.182/- allowed for shifting the wire-fencing gate and compensation for trees. Rights of owners in final plot, as per their shares in original plot.

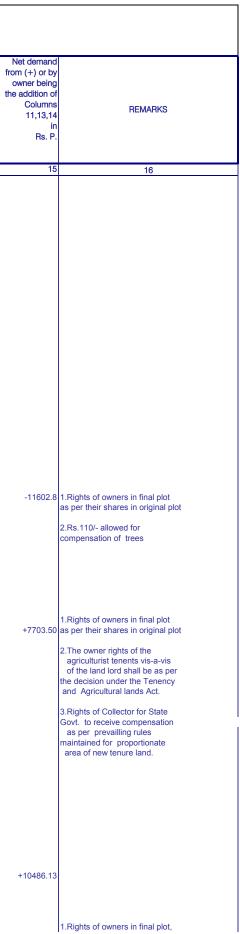
							F	INAL TO	WN PLANNIN		SURAT NO. Rule 21 &		A-KHATODAR	RA)				
									REDISTRIE	UTION AND	VALUATIO		ENT					
					Origir	nal Plot	N RUPEES			FINA		N RUPEES		Contribution(+) compen	Increment (section 78)	Contribution (Section 79) 50	Addition to (+) or deduction	
						VALUE II	TIOPELS			Undev			/eloped	sation(-)	Column 10(a)	% of Column	from (-)	0\
Case No.	NAME OF OWNER	Tenure	City/R Survey Number	Number	Area in sq.Mtr.	Without reference to value of Structures in Rs. P.	Inclusive of Structures in Rs.P.	Number	Area in sq.Mtr.	Without reference to value of Structures in Rs. P.	Inclusive of Structures in Rs. P.	Without reference to value of Structures in Rs. P.	Rs. P.	(section 80) Column 9(b) minus Column 6(b)	minus Column 9(a) in Rs. P.	12	Contribution to be made under other sections in Rs. P.	r
1	2	3	3(a)	4	5	6(a)	6(b)	7	8	9(a)	9(b)	10(a)	10(b)	11	12	13	14	<u> </u>
	4.Shri Kantilal Girdharlal Patel 5.Shri Ambaben Girdharlal Patel 6.Shri Mangubhai Vitthal bhai patel																	
260/1	1. Shri Harshadbhai Somabhai 2. Shri Balvantrai		30/P	244/A	G.T. 1513	287546	287546	344 345	6967 5853		132373 111207							
	Somabhai New Holder :-	С	1135		250.37					243580	- 243580	310885	310885	-43966	67305	33652.5	5 -	
	3.Shri Nagindas Somabhai 4.Shri Hasmukhlal Somabhai (3)	С	1136		166.3										l ers in final plot, ares in original p	plot.		
	Shri Kantilal Ramanlal Shri Bachubhai alies Ramanlal Jaykisondas Other rights :- The Surat Peoples Co.Op. Bank Ltd. Surat.	С	1137		166.3									if any existin hereby trans plot No.345 3.Right of mor	tgage to receive	al		
	(4) Shri Arvindlal Ramanlal Shri Bhupendra Ramanlal Other rights :- The Surat Peoples Co.Op. Bank Ltd. Surat. (5)	С	1138		166.3									mortgaged a	mount only.			
	Shri Pravinchandra Ramanlal Shri Harishchandra Ramanlal Other rights :- The Surat Peoples Co.Op. Bank Ltd. Surat.	С	1139		166.3													
	(6) Bai Shantaben wf/o Chimanlal Narottamdas Bankwala	С	1140		166.3													
	(7) Shri Sanmukhlal Nanabhai Gatorwala (8)	С	1141		166.3													
	Shri Champaklal Nanabhai Gatorwala (9)	С	1142		166.3													
	Shri Arvindlal Nanabhai Gatorwala (10)	С	1143		166.3													
	Shri Chimanlal Mohanlal Gatorwala Encumbrances :- The Surat People Co.Op. Bank Ltd. Surat	С	1144		166.3													
	(11) Shri Ratilal Mohanlal Gatorwala Encumbrances :- The Surat People Co.Op. Bank Ltd. Surat	С	11145		166.3													
	(12) Bai Shantaben wf/o Chhotalal Maganlal Gatorwala	С	1146		166.3													
	(13) Bai Sumitaben Wf/o Jayantilal Maganlal Gatorwala	с	1147		166.3													
	(14) Bai Lalitaben Wf/o Ratilal Maganlal Gatorwala (15)	С	1148		166.3													
	Bai Hasumatiben Wf/o	С	1149		166.3													



Math of Coversion Tanak Org. Building with the probability of the prob								F	INAL TO		(See	e Rule 21 &	35)	-KHATODAR	A)				
						Origin	nal Plot			REDISTRIE			N STATEWIE		Contribution(Increment	Contribution	Addition to (+)	N
Byse No.C Dr CORDEH Ref. W Anore Monte of the Mo								N RUPEES				VALUE II	N RUPEES		+) compen	(section 78)	(Section 79) 50	or deduction	fron
Base Participant Properties Properis Properties <th></th> <th>/eloped</th> <th></th> <th></th> <th></th> <th></th> <th></th> <th></th> <th>0\ the</th>												/eloped							0\ the
Number of Marken Marken Marken C 1100 C 100 100 100 100 100 100 100 100 100 100 100 100 100 10		NAME OF OWNER	Tenure				reference to value of Structures in	Structures	Number		reference to value of Structures in	Structures in	reference to value of Structures in	Structures in	Column 9(b) minus Column	9(a) in Rs.	12	be made under other sections in	
Number of Marken Marken Marken C 1100 C 100 100 100 100 100 100 100 100 100 100 100 100 100 10		0		2(1)								0(1-)	(0())	10(1)		10	10		
	1		3	3(a)	4	5	6(a)	6(b)	7	8	9(a)	9(0)	10(a)	10(b)	11	12	13	14	
		Gatorwala																	
			С	1150		166.3													
		Ambaram Patel	С	1151		166.3													
		Shri Narandas Haridas Patel	С	1152		166.3													
			С	1153		166.3													
Bit Label Visions Patel C 1154 196.3 C) 1156 196.3 C) 1157 196.3 C) 1157 196.3 C) 1157 196.3 C) 1158 196.3 C) 1158 196.3 C) 1159 196.3 C) 1159 196.3 C) 1159 302.6 C) 1159 302.6 C) 1159 302.6 C) 1159 302.6 C) 1159.3 302.6 C) 1159.3 302.6 C) 1159.3 302.6 C) 1159.3 302.6 C) 1172 309.647 C) 1159.3 309.647		Patel																	
SNI Automa Page 0 1153 1983 SNI SNI 1983 1983 1983 SNI SNI SNI 1983 1983 SNI SNI SNI SNI 1983 SNI SNI SNI SNI SNI SNI			с	1154		166.3													
C20 C20 1157 1053 Semena V Kenikal C 1157 1083 Semena V Kenikal C 1157 1083 Semena V Kenikal C 1158 3326 Semena V Kenikal C 1159 3526 Semena V Kenikal C 1159 3225 Semena V Kenikal C 1158 3266 Semena V Kenikal C 1158			C	1155		166.3													
123 C 117 196 Partner Sine Sine Sine Markatelli Bebratelli Bebrate		(22)																	
Cale and bala de la construit d		(23)	С	1156		166.3													
Find			С	1157		166.3													
Shi Jayathili Dahyathili C 1189 332.6 Bayati C 1189 332.6 Presider of S. Kuakuti C 1100 665.2 Shi Bahathili Marotambhal C 1100 665.2 C 1174 3508.8 Shi Bahathili Marotambhal C 1100 C 1174 3508.8 C 1172 3508.8 C 1100 650.9 Shi Hahuthili Somathili C 1190.9 1172 1172 1172.9 1173 1173.9 1190.9 1173 1190.9 1190.9 1174 1190.9 1190.9 1173 1190.9 1190.9 1174 1190.9 1190.9 1175 1190.9 <td< td=""><td></td><td>Firm :- Shri Shankarlal Bechardas</td><td></td><td></td><td></td><td></td><td></td><td></td><td></td><td></td><td></td><td></td><td></td><td></td><td></td><td></td><td></td><td></td><td></td></td<>		Firm :- Shri Shankarlal Bechardas																	
Novi roboting - Freederic of S. Andershall C. Table - Too		Shri Jayantilal Dahyabhai Bhagat	C C			332.6													
$ \begin{bmatrix} 20 \\ 1134 \\ 1984 \\$		New Holder :- President of S.K.Industrial Co.Op.Society Ltd.	с			665.2													
$\begin{bmatrix} 27 \\ 192$																			
$\begin{bmatrix} 20 \\ 100$			С			3698.47													
$ \left[\begin{array}{c} 20 \\ Shri Harshadral Somabhal \\ Shri Harshadral Somabhal \\ Shri Balvantal Somabhal \\ Shri Balvantal Somabhal \\ Shri Balvantal Somabhal \\ 1197 \\ 1173 \\ 1$				1186 & 1188 To															
Shri Harshadrai Somabhai C 1164 2025 To To To 1169.8 1171 1169.8 1171 To To Very Holder :- Ta Ta Shri Harshadrai Somabhai C 1193 Ta Very Holder :- Ta Ta Ta Shri Harshadrai Somabhai C 1193 Ta Jayeshkumar Ratilal (28) Ta Ta Ta Jayeshkumar Ratilal (28) Ta Ta Ta Bai Revaben D/o C 1196 To To G30) Ta To To To Bai Kamuben D/o C 1197 T6.99 To To Somabhai Kanjibhai C 1197 T6.99 To To To			С	То		636.98													
1173 1173 (27) 1173 New Holder :- 1193 Shri Harsadrai Somabhai C Orinzor, as a guardian of minor :- 1193 Jayeshkumar Ratiial - (28) - New Holder :- - Narendrakumar Lalbhai C Contractor - (29) - Bai Revaben D/o C Tinge - (30) - Bai Kamuben D/o C Somabhai Kanjibhai - Bai Kamuben D/o C Somabhai Kanjibhai - (31) -		Shri Harshadrai Somabhai	С	To 1169 & 1171		2025													
Contractor, as a guardian																			
Narendrakumar Lalbhai C 1194 184.96 Contractor (29) 5 Bai Revaben D/o C 1195 Somabhai Kanjibhai To (30) 1196 Bai Kanuben D/o C (30) The Bai Kanuben D/o C (31) The (31) The (31) The (31) The (31) The (32) The (33) The (34) The (35) The (36) The (37) The (38) The (39) The (31) The (31) The (31) The (31) The (31) The		Contractor, as a guardian of minor :- Jayeshkumar Ratilal (28)	С	1193		186.75													
Bai Revaben D/o C 1195 361.61 Somabhai Kanjibhai To 1196 (30) 1196 1196 Bai Kamuben D/o C 1197 Somabhai Kanjibhai 1197 (30) 1197 Bai Kamuben D/o C Somabhai Kanjibhai 1197 (31) 1197		Narendrakumar Lalbhai Contractor	С	1194		184.96													
(30) Bai Kamuben D/o C 1197 176.99 Somabhai Kanjibhai (31)		Bai Revaben D/o	С	То		361.61													
		Bai Kamuben D/o Somabhai Kanjibhai	С			176.99													
		(31) Bai Lilavatiben D/O	С	1198		174.38													



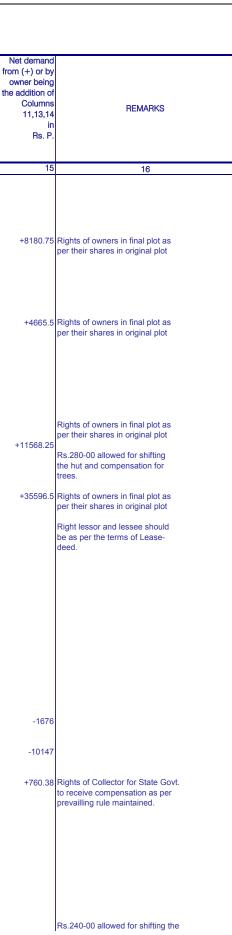
NAME OF OWNER	Tenure			Ortete				REDISTRIB		Rule 21 & 3		NT					
	Tenure			Origin	al Plot					AL PLOT			Contribution(Increment	Contribution	Addition to (+)	1
	Tenure				VALUE IN	N RUPEES	-		Undev	VALUE IN eloped	NRUPEES	eloped	+) compen sation(-)	(section 78) Column 10(a)	(Section 79) 50 % of Column	or deduction from (-)	fro
2		City/R Survey Number	Number	Area in sq.Mtr.	Without reference to value of Structures in Rs. P.	Inclusive of Structures in Rs.P.	Number	Area in sq.Mtr.	Without reference to value of Structures in Rs. P.	Inclusive of Structures in Rs. P.	Without reference to value of Structures in Rs. P.	Inclusive of Structures in Rs. P.	(section 80) Column 9(b) minus Column 6(b)	minus Column 9(a) in Rs. P.	12	Contribution to be made under other sections in Rs. P.	
	3	3(a)	4	5	6(a)	6(b)	7	8	9(a)	9(b)	10(a)	10(b)	11	12	13	14	
32) 3ai Shardaben D/o Somabhai Kanjibhai	С	1199		171.73													
33) 3ai Bhanumati D/o Somabhai Kanjibhai 34)	с	1200		168.58													
34) 3ai Manjilaben D/o Somabhai Kanjibhai 35)	С	1201		166.53													
Shri Harshadrai Somabhai Shri Balvantrai Somabhai Kamuben Somabhai Shardaben Somabhai Shardaben Somabhai Shanumatiben Somabhai Vanjulaben Somabhai Varendrakumar Lalbhai & Dthers 36) Vew Holder :- Shri Champaklal Ambaram Iariwala Dwners of Super Structure Partners of M/s. MOhanlal and Bros. Firm :- Shri Mohanlal Ambaram	с	1170		2077.64 - 197.92 - 15134.11 i.e. 15134													
Shri Kantilal Ambaram I.Shri Harshadrai Somabhai 2.Shri Balvantrai Somabhai 3.Bai Laxmiben wf/o Somabhai Kanjibhai	Ag Ag	30/P 1131 1132 1133	244/B	2405.74 2234.18 2047 82	192071		347 (T)	8255	156845	156845	204311.25	204311.25	-35336	47466.25	23733.13	-	
. Shri Harshadrai Somabhai 5.Shri Balvantrai Somabhai	Ag	1134		3420.92 10108.66	0												
A) I.Shri Kikubhai alias Prasannavadan Chhotubhai 2.Shri Bhaskarbhai Chhotubhai 3.Shri Harvadan Navnitlal Vaidya 4.Shri Chandrakant Navnitlal Vaidya 5.Shri Ashoklumar Navnitlal Vaidya Agricultural Tenents :- .Shri Asamanlal Motiram Desai 2.Shri Vasantlal Motiram Desai B) 1.Bai Gajraben wd/o Bhimbhai Radhaji 2.Shri Arvindkumar Bhimbhai	Ag	(27+28 +29) P 418	245	4244	50928	3 50928	166	3148	47220	47200	70043	70043	-3708	22823	11411.5	-	
3.Shri Harshadrai Bhimbhai Govt. of Gujarat /ahivatkarta, Executive Engineer, Canal Division,	DD DD	419 420	246	4758.44 5420.28 10178.72		3 122148	352	9069	108828	108828	156440.25	156440.25	-13320	47612.25	23806.13	-	
	hri Harshadrai Somabhai hri Balvantrai Somabhai amuben Somabhai hardaben Somabhai hardaben Somabhai anjulaben Somabhai arendrakumar Lalbhai & thers (6) ew Holder :- hri Champaklal Ambaram ariwala wners of Super Structure artners of M/s. MOhanlal hd Bros. Firm :- hri Mohanlal Ambaram hri Champaklal Ambaram hri Champaklal Ambaram hri Champaklal Ambaram hri Champaklal Ambaram shri Balvantrai Somabhai Shri Harshadrai Somabhai Shri Harshadrai Somabhai Shri Harshadrai Somabhai Shri Harshadrai Somabhai Shri Harshadrai Somabhai Shri Hashadrai Somabhai Shri Harvadan Navnitlal Vaidya Shri Ashoklumar Navnitlal Vaidya Shri Ashoklumar Navnitlal Vaidya Shri Ashoklumar Navnitlal Vaidya Shri Ashoklumar Desai Shri Arsantlal Motiram Desai Shri Arshadrai Bhimbhai Radhaji Shri Arvindkumar Bhimbhai Shri Harshadrai Bhimbhai	hri Harshadrai Somabhai hri Balvantrai Somabhai amuben Somabhai hardaben Somabhai hardaben Somabhai hardaben Somabhai anjulaben Somabhai anjulaben Somabhai anjulaben Somabhai arendrakumar Lalbhai & thers (6) ew Holder :- hri Champakial Ambaram ariwala wners of Super Structure artners of W.s. MOhanlal d Bros. Firm :- hri Mohanlal Ambaram hri Champakial Ambaram hri Champakial Ambaram hri Kantilal Ambaram hri Kantilal Ambaram hri Kantilal Ambaram hri Kantilal Ambaram hri Kantilal Ambaram hri Kantalial Ambaram hri Kantilal Ambaram hri Kantilal Ambaram hri Kantilal Ambaram hri Kantilal Ambaram hri Kantalial Ambaram hri Kantilal Ambaram Shri Harshadrai Somabhai Shri Harshadrai Bhimbhai Shri Harshadrai Shi Harshadrai Bhimbhai Shri Harshadrai Bhimbhai Shri Harshadrai Shi Harshadrai Shi Harshadrai Shi Harshadrai Shi Harshadrai Shi Harshadrai Shi Harshadrai Shi Harshadr	hri Harshadrai Somabhai hri Balvantrai Somabhai anuben Somabhai alitaben Somabhai hardaben Somabhai anjulaben Somabhai arendrakumar Lalbhai & thers (6) ew Holder :- hri Champaklal Ambaram ariwala wners of Super Structure artners of M/s. MOhanlal d Bros, Firm :- hri Champaklal Ambaram hri Mohanlal Ambaram hri Champaklal Ambaram hri Champaklal Ambaram hri Champaklal Ambaram hri Champaklal Ambaram hri Champaklal Ambaram hri Shri Balvantrai Somabhai Shri Balvantrai Somabhai Shri Harshadrai Somabhai Shri Harvadan Navnitlal Vaidya Shri Ashoklumar Navnitlal Vaidya Shri Ashoklumar Navnitlal Vaidya Shri Ashoklumar Navnitlal Vaidya Shri Ashoklumar Navnitlal Vaidya Shri Ashoklumar Navnitlal Vaidya Shri Ashoklumar Navantlal Voitram Desai 3) Bai Gajraben wd/o Bhimbhai Radhaji Shri Harshadrai Bhimbhai Shri Harshadrai Bhimbhai Shri Harshadrai Bhimbhai Shri Harshadrai Bhimbhai	hri Harshadrai Somabhai hri Balvantrai Somabhai anuben Somabhai alitaben Somabhai anjulaben Somabhai anjulaben Somabhai anjulaben Somabhai anjulaben Somabhai anjulaben Somabhai arendrakumar Lalbhai & thers (6) ew Holder :- hri Champaklal Ambaram hri Champaklal Ambaram hri Champaklal Ambaram hri Champaklal Ambaram hri Mohanlal Ambaram hri Mohanlal Ambaram hri Mohanlal Ambaram hri Mohanlal Ambaram hri Santanatrai Somabhai Shri Balvantrai Somabhai Shri Balvantrai Somabhai Shri Balvantrai Somabhai Shri Balvantrai Somabhai Shri Balvantrai Somabhai Shri Balvantrai Somabhai Shri Harshadrai Somabhai Shri Balvantrai Somabhai Shri Harshadrai Boman Bai Gajrabha Wdo Bhimbhai Shri Harshadrai Bhimbhai Shri Harshadrai Shri Harshadrai Shri Harshadrai Shri Harshadrai Shri Harshadrai Shri Harshadrai Shri Harshadrai Shri Harshadrai Shri Harshadrai Shri Harshadra	hri Harshadrai Somabhai hri Balvantrai Somabhai anuben Somabhai anuben Somabhai anuban Somabhai anuban Somabhai anuban Somabhai anuban Somabhai anuban Somabhai anuban Somabhai arendrakumar Lalbhai & thers 6) ew Holder :- hri Champakial Ambaram hri Champakial Ambaram hri Champakial Ambaram hri Kantilal Ambaram hri Santali Kanjibhai Shri Baavantrai Somabhai Ag Shri Ashoklumar Desai Shri Ashoklumar Desai Shri Harshadrai Bhimbhai Adhaji Shri Harshadrai Bhimbhai Adhaji Shri Harshadrai Bhimbhai Adhaji Shri Harshadrai Bhimbhai	hir Harshadrai Somabhai amuben Somabhai amuben Somabhai andaben Somabhai aradiaben Somabhai C 1187 hir Champakial Ambaram hir Kanilal Motiram Desai hir Harshadrai Bhimbhai hir Harshadrai Bhimbhai hir Harshadrai Bhimbhai hir Harshadrai Bhimbhai hir Harshadrai Bhimbhai hir Harshadrai Bhimbhai hir Kanila Motiram Da hir Kanila Motiram hir Ka	hir Harshadrai Somabhai amuben Somabhai amuben Somabhai alidaben Somabhai angluaben Somabhai Ag 1131 Shri Harshadrai Somabhai Shri Harshadrai Somabhai Ag 1134 Shri Bakvantrai Somabhai Ag 1134 A	hri Harshafai Somabhai amuben Somabhai amuben Somabhai andaben Somabhai andaben Somabhai andaben Somabhai andaben Somabhai anglaben Somabhai Ag 1131 Shri Harshadrai Somabhai Shri Harshadrai Somabhai Shri Harshadrai Somabhai Ag 1132 Shri Harshadrai Somabhai Ag 1134 Ag	hir Harshafaral Somabhai amuben Somabhai amuben Somabhai anadaten Somabhai d Bros. Firm hir Champakia Ambaram hir Somabhai Shir Harahadrai br>Shir Harahadrai Somabhai Shir Harahadrai Somabhai Shir Harahadrai Somabhai Shir Harahadrai Shir Harahadrai Shir Harahadrai Shir Harahadrai Shir Harahadrai Shir Harahadrai Shir Harahali Moliram Desa Shir Harahai Shir Harahadrai Shir Harahah	hi Hasharda Somabhai ambee Somabhai ambee Somabhai ardeda Somabhai ardeda Kanbaran Brisher Somabhai ardeda Ambaran er Hoffer - e wholer - bitres 6) wines of Super Structure artness of W. MOhaniai de Gos, Fim - in Meanal Ambaran hi Gandia br>hi Gandi	hi Hashadai Somabhai briadara Somabhai muchadhan Somabhai harumatadan Somabhai araunatadan Somabhai Arag 1132 Shi Balvantrai Somabhai Ag 1133 Shi Balvantrai Somabhai Ag 1133 Shi Balvantrai Somabhai Ag 1133 Shi Balvantrai Somabhai Baltamilea Walaya Shi Baltamilea Walaya Shi Balt	hiri Harabata Somabha minden Somabha manden Somabha s	his Hambardani Somabala hishaman Somabala hishama	hi kiensteinie Sonstatui his kiensteinie Sonstatui Bilkon Bilkon Sonstatui Bilkon Sonstatui Bilkon Bilkon Sonstatui Bilkon Bilkon Sonstatui Bilkon Bilkon Sonstatui Bilkon B	hi ki karbanda Somahala hin karbanda Somahala hannyabi karbanda hannyabi karbanda han	$ \begin{array}{c c c c c c c c c c c c c c c c c c c $	$ \begin{array}{c c c c c c c c c c c c c c c c c c c $



											Rule 21 &								
									REDISTRIB			N STATEME	NT						
					Origir	nal Plot	RUPEES			FINA		N RUPEES		Contribution(+) compen	Increment (section 78)	Contribution (Section 79) 50	Addition to (+) or deduction	Net demand from (+) or by	
						VALUE IN	NUFEES			Undev			loped	sation(-)	Column 10(a)		from (-)	owner being	
			ou /			Without				Without		Without	Inclusive of		minus Column	12	Contribution to		
Case No.	NAME OF OWNER	Tenure	City/R Survey Number	Number	Area in	reference to	Inclusive of	Number	Area in	reference to	Inclusive of		Structures in	Column 9(b) minus Column	9(a) in Rs.		be made under other sections		
			- Harrison	Turnoor	sq.Mtr.	value of	Structures	Number	sq.Mtr.	value of Structures in	Structures	value of Structures in	Rs. P.	6(b)	P.		in	in	
						Structures in Rs. P.	in Rs.P.			Rs. P.	in Rs. P.	Rs. P.					Rs. P.	Rs. P.	
1	2 Shri Nathubhai Maganlal	3 C	3(a) 25/1	4 247/A	5 29539	6(a) 295390	6(b) 295390	7 353	8 25643	9(a) 269251.5	9(b) 269251.5	10(a) 429520.25	10(b) 429520.25	11 -26138.5	12 160268.75	13 80134.38	14	15 +53995.88	
	Shri Shantilal Maganlal	Ŭ	409	24117	20000	200000	20000	000	20040	200201.0	200201.0	423320.23	420020.20	-20100.0	100200.75	00104.00	_		plot
	Shri Ratilal Maganlal Laitwala																		2.The am as in Col.
2.	Partners of Nathubhai																		to Shri(1)
	Bahanabhai Firm																		
	Shri Manchharam Nathabhai																		(2) Shanti Maganla
	Shri Kalidas Nathubhai																		
	Shri Ambaram Nathubhai Shri Jamiyatram																		3.The amo as in Col.1
	Nathubhai																		distributed
3.	Partners of N.B.Dying																		plotted an
	Firm Shri Vinodchandra																		and the sa owners in
	Gamanlal																		held by the
	Nayantara Manharlal																		
4.	Shri Chimanlal Bhagwandas Mehta																		
5.	Smt.Shantaben																		
6	Chimanlal Mehta Shri Ishwarlal Joitaram																		
	Shri Chhotalal Maganlal																		
8.	Shri Harkisandas Maganlal																		
9.	Shri Jayantilal Maganlal).Shri Rameshchandra																		
	Harilal																		
	Ramlal Ichchharam																		
	Shri Ramchandra Ishwarlal																		
	B.Mahalaxmiben Madhavlal																		
	Shankarlal Shethidas																		
	5.Ambaram Khepchand 5.Jivanbhai Motiram																		
	Partners of Ganeshbhai																		
	Ishwarlal & Co. Shri Ganeshbhai																		
	Ishwarlal																		
	S.Shri Hargovan Abhechand																		
19).Shri Prahladbhai Motiram																		
).Shri Kantilal Abhechandas																		
	.Shri Virbhai Prabhubhai 2.Shri Dwarkadas Motiram																		
	B.Shri Ashokkumar																		
	Chimanlal																		
	I.Shri Girishkumar Ratilal 5.Shri Hasmukhlal																		
	Champaklal																		
	S.Shri Harishbhai Dwarkadas Patel																		
	Shri Madhavlal Haridas																		
	3.Smt.Maniben Chimanlal																		
).Smt.Puriben Babaldas).Smt.Shantaben																		
	Shankarlal Patel																		
31	.Smt.Pashiben																		
32	Ranchhoddas Shri Shankarlal																		
	Hargovandas Patel																		
	B.Shri Parsottamdas Amthadas																		
	Antinadas I.Shri Kanjibhai Kishordas																		
	5.Shri Dahyabhai																		
34	Madhavdas S.Shri Tribhovandas																		
	Shivram																		
37	.Shri Ishwarlal																		
	Lakhudas Patel 3.Shri Laxmanbhai																		
30	Joitaram Patel																		
39	Partners of Choksi Silk																		
	Mills Partnership Firm																		


Net demand rom (+) or by owner being he addition of Columns 11,13,14 in Rs. P.	REMARKS
15	16
	as per their shares in original
	plot 2.The amount of compensation as in Col.11, should be paid to Shri(1) Nathubhai Maganlal
	(2) Shantilal Maganlal, (3) Ratilal Maganlal who loose the land
	3.The amount of contribution as in Col.13, should be
	distributed by the total net plotted area of the Final Plot
	and the same should be paid by the owners in proportion to the area held by them in the final plot.

							F	INAL TO	WN PLANNIN REDISTRIB	G SCHEME (See	RM - F SURAT NO. Rule 21 & 3 VALUATIO	35)		A)				
					Origir	nal Plot	N RUPEES			FIN/		N RUPEES		Contribution(+) compen	Increment (section 78)	Contribution (Section 79) 50	Addition to (+) or deduction	N fror
						VALUE II	INDI LLO			Undev	reloped		eloped	sation(-)	Column 10(a)	% of Column	from (-)	0
Case No.	NAME OF OWNER	Tenure	City/R Survey Number	Number	Area in sq.Mtr.	Without reference to value of Structures in Rs. P.	Inclusive of Structures in Rs.P.	Number	Area in sq.Mtr.	Without reference to value of Structures in Rs. P.	Inclusive of Structures in Rs. P.	Without reference to value of Structures in Rs. P.	Inclusive of Structures in Rs. P.	(section 80) Column 9(b) minus Column 6(b)	minus Column 9(a) in Rs. P.		Contribution to be made under other sections in Rs. P.	
1	2	3	3(a)	4	5	6(a)	6(b)	7	8	9(a)	9(b)	10(a)	10(b)	11	12	13	14	
	Shri Abdulsattar Haji Shri Ishmail & Mohmad Safi Haji Shri Ishmaile & Mohmad hanif Haji Ishmile.																	
263/2	Shri Thakorbhai Prabhubhai Shri Hargovindbhai Parbhubhai Shri Jekishanbhai Parbhubhai Shri Ishwarlal Parbhubhai	Ag	<u>25/2</u> 412	247/B	7965	87615	87615	362	6782	74602	74602	116989.5	116989.5	-13013	42387.5	21193.75	j -	
264	 Shri Ramanlal Motiram Vahivatkarta of Joint Family :- Smt.Gajaraben wd/o Bhimbhai Raghubhai Shri Arvindkumar Bhimbhai Shri Harshadbhai Bhimbhai 	Ag	23 410	248	31052	217364	217364	356	22484	163009	163009	281050	281050	-54355	118041	59020.8		
265	New Holder :- Nand Industrial Co.Op. Society Ltd. 2.Anand Industrial Co.Op. Society Ltd.	С	24P 411	249	29233	248480.5	248480.5 280 248760.5	359 358	17757 4255 22012	150934.5 36167.5 187102	36167.5	270704.25 62761.25 333555.5		-61658.5	146453.5	73226.75	j -	
266	(Shri Punamchand Jamnadas Madrasi) Shri Ratilal Jamnadas Madrasi Shri Harkishan Jamnadas Madrasi Shri Jagmohan Jamnadas Madrasi Shri Tuljaram Jamnadas Madrasi Shri Kishorchandra Jamnadas Madrasi Shri Pravinchandra Jamnadas Madrasi Shri Vrajlal Jamnadas Madrasi Other Rights :- The Surat Electricity Co. Ltd., 48 sq.Mts. of Iand on lease for fifty years from 1-8-'66.	С	<u>22+45</u> 413	250	18449	221388	221388	363	16188	194256	194256	319713	319713	-27132	125457	. 62728.5		
268	Collector for Government of Gujarat		21 415	251	4652	46520	46520	367	3552	31968	31968	57720	57720	-14552	25752	12876	5 -	
267/1	Government of Public Works Department Roads	D	20 416	252/A	3679	44148	44148	366	2248	26976	26976	41026	41026	-17172	14050	7025	- -	
267/2	(Shri Pumanchand Jamnadas Madrasi) Shri Ratilal Jamnadas Madrasi Shri Harkishan Jamnadas Madrasi Shri Jagmohan Jamnadas Madrasi Shri Tuljaram Jamnadas Madrasi) Shri Punamchand Jamnadas Madrasi	New	Khadi & Kharaba land with out numbered joining to R.S.NO. 22+45 414	252/B	965	8685	8685	365	779	7011	7011	11879.75	11879.75	-1674	4868.75	2434.38	-	
269	Trustees of Shri Surat	С	18/19	253	34131	682620	682620	369	25309	506180	506180	664361.25	664361.25					




							F		WN PLANNIN	G SCHEME	RM - F SURAT NO.6 Rule 21 & 3	•	KHATODAR	A)					
									REDISTRIB	UTION AND	VALUATION		NT						
					Origir	nal Plot	RUPEES			FINA	L PLOT VALUE IN			Contribution(+) compen	Increment (section 78)	Contribution (Section 79) 50	Addition to (+) or deduction	Net demand from (+) or by	
						VALUE IN		1		Undeve			loped	sation(-)	Column 10(a)	% of Column	from (-)	owner being	
Case No.	NAME OF OWNER	Tenure	City/R Survey Number	Number	Area in sq.Mtr.	Without reference to value of Structures in Rs. P.	Inclusive of Structures in Rs.P.	Number	Area in sq.Mtr.	Without reference to value of Structures in Rs. P.	Structures	Without reference to value of Structures in Rs. P.	Inclusive of Structures in Rs. P.	(section 80) Column 9(b) minus Column 6(b)	minus Column 9(a) in Rs. P.	12	Contribution to be made under other sections in Rs. P.	the addition of Columns 11,13,14 in Rs. P.	BEMABKS
											110.11.								
1	2	3	3(a)	4	5	6(a)	6(b)	7	8	9(a)	9(b)	10(a)	10(b)	11	12	13	14	15	
	Kshtriya Samaj Trusti Shri Bhagwandas Krishnaram Lekhadia Shri Pranlal Hiralal Bachkaniwala		1209 To 1219				240(HT) 682860	377 376	910 591 26810	17290 11229 534699	17290 11229 534699	22977.5 14922.75 702261.5	22977.5 14922.75 702261.5	-148161	167562.5	83781.25	-	-64379.75	hut and compensation for trees.
	Shri Phirojsha Jahangirji Shri Jal Jahagirji Shri Jemi Jahagirji	Ag	17/4 1220	254	13960	69800	69800	371	10531	52655	52655	129004.75	129004.75	-17145	76349.75	38174.88	-		Rights of owners in final plot, as per their shares in original plot.
	Shri Mohanlal Maganlal Shri Nanalal Maganlal Shri Ratilal Maganlal Shri Jayantilal Maganlal	Ag	17/3 1221	255	8961	44805	44805	372	6808	34040	34040	83398	83398	-10765	49358	24679	-	+13914	Rights of owners in final plot, as per their shares in original plot.
	Vahivatkarta of Govanji Maharaj Surat. Shri Kanaiyalal Harkishandas Modi Other Remarks :- Receiver Second Asstt.Court Agricultured tenents : Shri Jorabhai Nathubhai	Ag	17/2 1222	256	21027	105135	105135	373	20387	101935	101935	163096	163096	-3200	61161	30580.5	-		The ownership rights of the agriculturist vis-a-vis- of the land-lord shall be as per the decisions under the Tenency and agriculture land act.
273 2.	Shri Punamchand Girdharlal Shri Anshubhai Girdharlal himself & Guardian of minors Kantilal Anshubhai Balvant Anshubhai Shri Jethalal Gandabhai alias Shri Chhaganlal himself and as a guardian of minors:- Son Tarun Jethalal & Minor brother Pravinchandra Gandabhai Shri Babubhai Gandabhai &	Ag	16 1352	257	10027	130351	130351 1055(WT) 131406	364 61	2736 4150 6886	19152 33200 52352	19152 33200 52352	36252 59137.5 95389.5	36252 59137.5 95389.5	-79054	43037.5	21518.75	-	-57535.25	 Rights of owners in final plot, as per their shares in original plot Rs.1055-00 allowed for the compensation of well and trees.
274	Shri Indravadan Gandabhai Shri Jegnath Co.Op.Housing Society Ltd. President :- Shri Kanchanlal Thakordas Chapadia Sacretary :- Shri Amruttal Atmaram Member :- Shri Nagindas Vanmalidas	С	15/B 1274 To 1351	258	9587	134218	134218	381	9540	133560	133560	193185	193185	-658	59625	29812.5	-	+29154.50	
2.	Smt.Godavariben wf/o Shrirang Soma Gajre. Smt.Shantaben wf/o	С	15/P 1224	259/A	G.T. 5136 42.07		66768	375	5136	66768	66768	93732	93732	-	26964	13482	-	+13482.00	 Rights of owners in final plot, as per their shares in original plot Rights of mortgagers and mortgagee
3.	Sapan Hari Igle. Smt.Savitriben wf/o Pranjivandas Zinabhai New Holder :-	C C	1225 1226		42.07 42.07														if any existing in this O.P.are hereby transferred to this final plot 3.Right of mortagagee to receive
5.	Shri Thakordas Jagjivandas Shri Ramanlal Hemraj Solanki Encumberances :- The Surat Peoples Co.Op.	C C	1227 1228		42.07 42.07														mortgaged amount only. 4.The amount of net demand as in Col.15 should be paid by the owners in proportion to the area held by them
6. 7.	Bank Ltd. Shri Bhaskar Vasudev Dane Smt.Kusumben wf/o Yashvantlal Chhaganlal Jagle Encumberances :- The Surat Peoples Co.Op.	C C	1229 1230 1231		42.07 84.14														in the final plot.
8.	Bank Ltd. Champaben Ganpatram Durgadas Kadvana Savitaben Wf/o	С	1232 1233		84.14														


							F	INAL TO		IG SCHEME	e Rule 21 &	35)	-KHATODAR	(A)				
					Origir	nal Plot			TLEBIOTTILE		AL PLOT			Contribution(Increment	Contribution	Addition to (+)	N
						VALUE I	N RUPEES					N RUPEES		+) compen	(section 78) Column 10(a)	(Section 79) 50 % of Column		from
Case No.	NAME OF OWNER	Tenure	City/R Survey Number	Number	Area in sq.Mtr.	Without reference to value of Structures in Rs. P.	Inclusive of Structures in Rs.P.	Number	Area in sq.Mtr.	Undex Without reference to value of Structures in Rs. P.	Inclusive of Structures in Rs. P.	United Structures in Rs. P.	eloped Inclusive of Structures in Rs. P.	sation(-) (section 80) Column 9(b) minus Column 6(b)	minus Column 9(a)	12	from (-) Contribution to be made under other sections in Rs. P.	r
1	2	3	3(a)	4	5	6(a)	6(b)	7	8	9(a)	9(b)	10(a)	10(b)	11	12	13	14	-
	Jayantilal Maganlal	C	1234		42.07	- (-7	- \- /		-									
10.	Dobkawala Jashwantiben Wf/O	с	1235		42.07													
10.	Davaji Kaluji	Ŭ	1200		42.07													
11.	Shri Natvarlal Hiralal Shri Jitendra Hiralal	С	1236/A		64.44													
12.																		
	Shri Prahlad Bhagirath Shah Shri Murlidhar Maneksha Shri Subhash Veniram Shri Narayan Damusha	С	1236/B		61.77													
13.	Hasumatiben Wf/o	С	1236		84.14													
	Ratilal Narbheram	~	1240		10.07													
14.	Shri Mohanlal Mulchand Contractor	С	1241		42.07													
15.	Shri Magansha Jagusha Encumberances :- The Surat Peoples Co.Op. Bank Ltd.	С	1242		42.07													
16.	Smt.Shantaben D/o Morarbhai Govanbhai	С	1243		42.07													
17.	Smt.Shantaben Murlidhar	С	1244		42.07													
18.	Solanki Encumberances :- The Surat Peoples Co.Op. Bank Ltd. Shri Ramanlal Babubhai	С	1245		42.07													
19.	Kathyre Shri Ramkrishan Yadav	с	1246		42.07													
19.	Danej Encumberances :- The Surat Peoples Co.Op. Bank Ltd.	C	1240		42.07													
20.	Bai Savitaben Wf/o Shantaben Fakira Afre Encumberances :- The Surat Peoples Co.Op.	С	1247		42.07													
21.	Bank Ltd. Shridhar Trambak Girdhar Trambak	С	1248 & 1249		84.14													
22.	Sukhlal Trambak New Holder :- Shri Bhikhalal Manishankar	С	1250 & 1251		84.14													
23.	Joshi Shri Krishna Damusha Danej Shri Yashvantlal Damusha	С	1252		42.07													
24	Danej Shri Ukharam Damusha Danej	С	1253		42.07													
25.	Shri Ramchandra Narayan Bhavsar Shri Dolat Narayn Bhavsar Shri Gangaram Narayan Bhavsar Shri Madhukar Narayan Bhavsar Encumbarances :- Surat People Co.Op. Bank Ltd.	С	1255 & 1256		84.14													
26.	Shri Babulal Hiramansha Solanki Smt.Lataben wf/o Babulal Hiramansha Solanki Encumbarances :- Surat People Co.Op. Bank Ltd.	С	1257 & 1258		84.14													
	Smt.Nirmalaben D/o Jekishan Raghunath Bhavsar	С	1259		42.07													
	Barku Ramchandra Patel	С	1260		42.07													
29.	New Holder :- Krishnaben Bhikhusha khatri	с	1261		42.07													




							F	INAL TO	WN PLANNIN REDISTRIB	G SCHEME (See UTION AND	Rule 21 &	35)						
					Origir	nal Plot				FIN/				Contribution(Increment (section 78)	Contribution (Section 79) 50	Addition to (+) or deduction	fro
						VALUE IN	N RUPEES	-		Lindev	value II reloped		eloped	+) compen sation(-)	Column 10(a)		from (-)	
Case No.	NAME OF OWNER	Tenure	City/R Survey Number	Number	Area in sq.Mtr.	Without reference to value of Structures in Rs. P.	Inclusive of Structures in Rs.P.	Number	Area in sq.Mtr.	Without reference to value of Structures in Rs. P.	Inclusive of Structures in Rs. P.	Without reference to value of Structures in Rs. P.	Inclusive of Structures in Rs. P.	(section 80) Column 9(b) minus Column 6(b)	minus Column 9(a)	12	Contribution to be made under other sections in Rs. P.	r
1	2	3	3(a)	4	5	6(a)	6(b)	7	8	9(a)	9(b)	10(a)	10(b)	11	12	13	14	-
30.	Tholubhai Babubhai	С	1262		42.07	, í				i í								
31.	Shri Prahladbhai Mhadevbhai Ravtole	С	1263		42.07													
32.	Naniben wf/o Dhirajlal Vitthaldas Pravinkumar Dhirajlal	С	1264		42.07													
33.	Natvarlal Dhirajlal Dhanuben wf/o Chhotalal Bhanabhai	с	1265		42.07													
34.	Shri Jamnadas Durlabhram Jariwala	С	1266		42.07													
35.	Shri Beniram Chimansa Suthare	С	1267		42.07													
36.	Shri Pranjivan Tulsidas Danej	С	1268		42.07													
37.	Shri Sitaram Bhikhusa Khatri	С	1269		42.07													
38. 39.	Shri Yashwant Gulabdas & Minors :- Hiralal Gulabdas & Ashok Gulabdas Rathod New Holder:-	С	1270		42.07													
40. 41.	Shri Chandrakant Farshram Shri Khimchand Maneklal Shri Hingraj Gruh Vasant Mandal's	C C C	1271 1272 1254		42.07 42.07 185.94													
	Workers & Vahivatkarta Shri Yashvantlal Chhaganlal Shri Ramlal Hemraj Solanki Murlidhar Hemraj Solanki New Holder :- President of Somvahiya Shastrajurn Kshtriya Samaj																	
42.	Khandesh Vibhag Shri Hingraj Gruh Vasant Mandal's Workers & Vahivatkarta Shri Yashvantlal Chhaganlal Shri Ramlal Hemraj Solanki Murlidhar Hemraj Solanki	С	1273		2930.51 - 5135.81 i.e. 5136													
275/2	New Holder :- 1.Shri Kalyanbhai Jorabhai 2.Shri Versibhai Chelabhai 3.Shri Dalubhai Jorabhai 4.Shri Laxmanbhai Dosabhai	С	15/P 1223	259/B	418	5435	5435 300(S) 5734		332	4316	4316	6059	6059	-1418	1743	8 871.5	5 -	
276	Shri Dineshchandra Amrutlal Dhamanwala	New	14/P 1207 1208	260/A + 260/B	8910.94 7534.75 16445.67 i.e. 16446.0	165770 299435	165770	380 86	8829 3449 12278	35352.25	35352.25	53459.5	53459.5		73288.5	36644.25	5 -	
277	Government :- Vahivatkarta, Excutive Engineer, Surat Canal Division, Surat	DD	14/P 1206	261	4439	102097	102097 880(FGT) 102977	379	3200	73600	73600	93600	93600	-29377	20000	10000) -	
278	1.Shri Vijubhai Manilal	с	13/1/P 1579 To	262	G.T. 952 548.93		219075 1740(HGT) 220815 -	385	8136	183060	183060	246114	246114	-37755	63054	31527	7 -	
	New Holder :- 2.Shri Shambhulal Farashram & his Heirs Shri Madanlal Farashram & his Heirs.	С	1601 1602		97.26 140.83													
	3.New Holder :- Shri Ratilal Thakorlal and his Heirs Shri Shantilal Thakordas & his Heirs Dhansukhlal	С	1603		0.03													



							F	INAL TO	WN PLANNIN		e Rule 21 &	35)		A)				
					Origir	nal Plot				FIN/	AL PLOT			Contribution(Increment	Contribution		
						VALUE IN	N RUPEES	-		Linday		N RUPEES	reloped	+) compen sation(-)	(section 78) Column 10(a)	(Section 79) 50 % of Column		from
Case No.	NAME OF OWNER	Tenure	City/R Survey Number	, Number	Area in sq.Mtr.	Without reference to value of Structures in Rs. P.	Inclusive of Structures in Rs.P.	Number	Area in sq.Mtr.	Without reference to value of Structures in Rs. P.	eloped Inclusive of Structures in Rs. P.	Without reference to value of Structures in Rs. P.	Inclusive of Structures in Rs. P.	(section 80) Column 9(b) minus Column 6(b)	minus Column 9(a)		Contribution to be made under other sections in Rs. P.	the a
1	2 Thakorlal and his Heirs	3	3(a)	4	5	6(a)	6(b)	7	8	9(a)	9(b)	10(a)	10(b)	11	12	13	14	
	Shri Kaushiklal Thakorlal and his Heirs Shri Katvarlal Thakorlal and his Heirs Iswarlal Thakorlal 4.New Holder :- Shri Atisukhlal Umedram & his Heirs Shri Kantilal Umedram & her Heirs 5.New Holder :- Shri Mohanlal Manilal & his Heirs 6.New Holder :- Shri Arjunlal Manilal & his Heirs 7.New Holder :- Shri Vadilal Manilal & his Heirs 8.New Holder :- Vajulal Manilal & his Heirs 8.New Holder :- 9.Seven partners :- 1. Shri Vadilal Manilal & his Heirs 10. Shri Arjunlal Manilal & his Heirs 11. Shri Vadilal Manilal & his Heirs 12. Shri Vadilal Manilal & his Heirs 13. Shri Vadilal Manilal & his Heirs 14. Shri Arjunlal Manilal & his Heirs 15. Shri Mohanlal Manilal & his Heirs 14. Shri Arjunlal Manilal & his Heirs 15. Shri Mohanlal Manilal & his Heirs 16. Shri Atilal Thakordas & his Heirs 17. Shri Shantilal Thakordas & his Heirs 18. Shri Dahnsukhlal Thakordas & his Heirs 18. Shri Kaushiklal Thakordas & his Heirs 18. Shri Kaushiklal Thakordas & his Heirs 18. Shri Shantilal Thakordas & his Heirs 19. Shri Shantilal Thakordas % his Heirs 19. Shri Shambulal Farashram & his Heirs 19. Shri Madanlal Farashram & his Heirs	с с с с	1604 1605 1606 1607 1608 1609 1610		91.03 91.45 135.11 126.25 107.35 <u>8187.9</u> 9525.11 i.e. 9525.0	-												
279	1-Shri Ratilal Jekisandas Jadia Shri Shantilal Jekisandas Jadia Shri Navintlal Jekisandas Jadia	с с с с	13/1+ 13/2/P 1611 1612 To 1617 1618 1624 1625 1629 To 1631 and 1633 To 1635 1632 &1636 1619	263	G.T. 9985 *254.81 946.39 *214.26 163.23 *219.75 996.44 *495.13 324.08	229655	229655	387	9866	226918	226918	3 283647.5	283647.5	-2737	56729.5	@/accept th	5 - ne area of C.T.S. own Planning Sch	

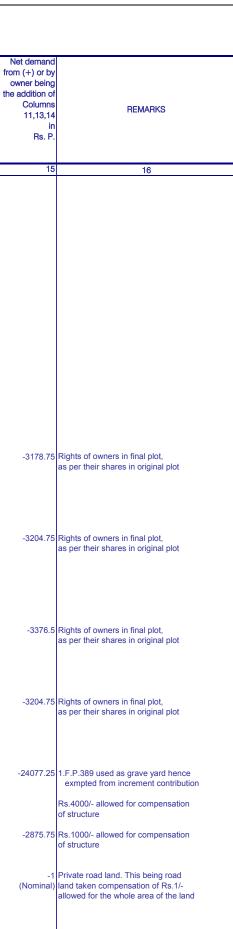


Undeveloped Developed sation(-) Column 10(a) % of Column from (-)														(A)				
					Oriair	nal Plot			REDISTRIE			N STATEINE		Contribution(Increment	Contribution	Addition to (+)	
					- Cing.		N RUPEES					N RUPEES			(section 78)	(Section 79) 50		fro
										Undev	reloped	Dev	eloped					C
Case No.	NAME OF OWNER	Tenure	City/R Survey Number	Number	Area in sq.Mtr.	Without reference to value of Structures in Rs. P.	Inclusive of Structures in Rs.P.	Number	Area in sq.Mtr.	Without reference to value of Structures in Rs. P.	Inclusive of Structures in Rs. P.	Without reference to value of Structures in Rs. P.	Inclusive of Structures in Rs. P.	(section 80) Column 9(b) minus Column 6(b)	9(a)	12	Contribution to be made under other sections in Rs. P.	
1	2	3	3(a)	4	5	6(a)	6(b)	7	8	9(a)	9(b)	10(a)	10(b)	11	12	13	14	
	Lallubhai	Ť	&	·	, , , , , , , , , , , , , , , , , , ,	0(0)	0(0)		Ŭ	0(0)			10(2)					
		~	1620		100.00													
	3-Shri Jaivadan Dahyabhai	С	1621		488.33													1
	Shri Jitendra Dahyabai Shri Dilipkumar		& 1623															1
	Dahyabhai		1020															1
	Shri Rajendra Dahyabhai																	1
	Ghariwala																	1
	4-Shri Chhotalal Himttlal	С	1626		164.25													1
	Vachhiyat 5-Shri Himattlal	С	1627		329.54													1
	Hargovandas Vachhiyat	C	&		529.04													1
			1628															1
	6-Shri Farashram	С	1638		2913.89													1
	Chhaganlal Jadia		То															1
	Obsi Jahuwada I		1642															1
	Shri Ishwarlal Chhaganlal Jadia																	1
	Shri Kantilal																	1
	Chhaganlal Jadia																	1
	Shri Navinchandra																	1
	Chhaganlal Jadia																	1
	7-New Holder:- Shri Chimanlal	С	1643		161.52													1
	Chhabildas Jariwala																	1
	8-New Holder :-																	1
	Smt.Pushpaben D/o	С	1644/A		80.76													1
	Thakordas Zinabhai																	1
	9-Shri Farashram	С	1644/B		80.76													1
	Chhaganlal Jaida Shri Ishwarlal																	1
	Chhaganlal Jaida																	1
	Shri Kantilal																	1
	Chhaganlal Jaida																	1
	Shri Navinchandra																	1
	Chhaganlal Jaida	~	1015		170.17													1
	10-New Holder ;- Shri Vrajlal Narbheram	С	1645		172.17													1
	11-New Holder :-	С	1646		312.4													1
	Shri Rangildas	-																1
	Narbheram																	1
	12-Shri Nagindas	С	1647		162.09													1
	Nathubhai Paachchigar Shri Dhirajlal																	1
	Nathubhai Paachchigar																	1
	13-Bai Hariben wf/o	С	1648		162.66													1
	Hiralal Thakordas																	1
	Mahadevwala	~	1010 T		540.00													1
	14-New Holder :- Shri Maganlal Ambaram	С	1649 To 1651		549.69													1
	15-Shri Farashram	С	1637		792.7													1
	Chhaganlal jadia	-			Road land													1
	Shri Ishwarlal				9984.85													1
	Chhaganlal Jadia				i.e. 9985.0	0												1
	Shri Kantilal																	1
	Chhaganlal Jadia Shri Navinchnadra																	1
	Chhaganlal Jadia																	1
	Shri Ratilal																	1
	Chhaganlal Jadia																	1
	Shri Shantilal																	1
	Jekishandas Jadia																	1
	Shri Navanitlal Jekishandas Jadia																	
	UCINICITICAS JAUIA																	
280	Shri Housing Commissioner		9P,11P,12	264	110867	1108670			10932	7 1093270	1093270	1557909.8	1557909.8	-20400	464639.8	232319.9) -	
	Gujarat Housing Board,		1055				13000(S											
	Ahmedabad.		1353 To				1121670	1										
	Other Rights :- 1542 in CTS No.2003, The		10 1578															
	Surat Electricity Co.Ltd.	С	1652															1
	for fifty years from	Ŭ	То															1
	Dt.1-1-62 and 16-1-72	1	2104	1	1	1	1	1	1	1	1	1	1		1		1	i i



							FI	NAL TO	WN PLANNIN		SURAT NO.6 Rule 21 & 3		-KHATODAR	A)					
,						1.001			REDISTRIB	UTION AND	VALUATION		NT	0.17			A 1 100		
					Origir	al Plot VALUE IN	RUPEES			FIN/	L PLOT VALUE IN	BUPFES		Contribution(+) compen	Increment (section 78)	Contribution (Section 79) 50	Addition to (+) or deduction	Net demand from (+) or by	
										Undev	eloped		eloped	sation(-)	Column 10(a)	% of Column 12	from (-)	owner being	
ase Io.	NAME OF OWNER	Tenure	City/R Survey Number	Number	Area in sq.Mtr.	Without reference to value of Structures in Rs. P.	Inclusive of Structures in Rs.P.	Number	Area in sq.Mtr.	Without reference to value of Structures in Rs. P.	Inclusive of Structures in Rs. P.	Without reference to value of Structures in Rs. P.	Inclusive of Structures in Rs. P.	(section 80) Column 9(b) minus Column 6(b)	minus Column 9(a) in Rs. P.	12	Contribution to be made under other sections in Rs. P.	the addition of Columns 11,13,14 in Rs. P.	REMARKS
	2	3	3(a)	4	5	6(a)	6(b)	7	8	9(a)	9(b)	10(a)	10(b)	11	12	13	14	15	16
	respectively																		
1/1	Shri shantilal Motichand	с	7-B 2105	265/A	G.T. 1383	359814	359814 10372(SHGT)	388 346	8882 1642		213168 27503.5	282003.5 37766	282003.5 37766						1.Rights of owners in final plot, as per their shares in original plot
	Panwala			200/11	4074.04		370186	89	1402	15422	15422	22782.5	22782.5	444000 5	00450 5	40000.05		70000.05	
	Shri Rameshchandra Motichand Panwala	С	2112 To		1274.84				11926	256093.5	256093.5	342552	342552	-114092.5	86458.5	43229.25	-	-70863.25	2.Rs.10372/- allowed for shifting the huts structure gate and
	Shri Nareshchandra Motichand Panwala		2114 (2115)		99.07 (409.03)														compensation for trees.
		С	2110		1391.59														
			To 2124																
2.	Shri Shantichand Motichand	С	2106		805.87														
	Panwala		2109 To		1055.12														
			2111 2118		268.25														
			2125		2422.38														
			To 2138																
3.	Shri Nareshchandra	С	2108		1002.67														
	Motichand Panwala		2117 2139		274.19 439.54														
			То																
			2145 2156		103.01														
			2157 2148		669.06 2.54														
			2148 2155/P		2.54 1133.63														
	Owner of Super Structure :- a-Shri Lallubhai Chhanabhai	с	2147		19.28														
	on the land of CTS	Ŭ	2171		13.20														
	No.2147 b-Bai Maniben wd/o	С	2149		44.64														
	Kacharabhai Ravjibhai																		
	on the land of CTS No.2149																		
	c- Shri Kacharabhai Nanabhai Rathod on	С	2150		47.19														
	the land of CTS																		
	No.2150 d-Shri Santosh Madhevrar	С	2151		26.65														
	Tole, on the land of	Ŭ	2.01		20.00														
	CTS No.2151 e-Bai Reva wd/o	с	2152		15.28														
	Shri Vijanand Bhagvati	-																	
	prasad on the land of CTS No.2152																		
	f- Shri Mohanbhai	С	2153		18.29														
	Chhotubhai Randeria on land of CTS No.2153																		
	g-Shri Sonabhai Budhiabhai Rathod on land of	С	2154		36.96														
	CTS No.2154	-	0.05																
	Rameshchandra Motichand Panwala	C C	2107 (2116)		1049.31 (283.56)														
		C	2158 To 2160		304.75														
		С	2171 To		414.91														
	Owners of Super Structure :-		2173																
	a-Shri Limjibhai Bhuliabhai	С	2163		31														
	on the land of CTS No.2163																		
	b-Shri Bhanabhai	С	2164		31.53														
	Becharbhai on the land of CTS No.2164																		
	c-Shri Govind Ravji Rathod	С	2165		39.4														
	on the land of CTS No.2165																		
	d-Shri Bodabhai Ukebhai	С	2166		34.37														
	on the land of CTS No.2166																		
	e-Shri Chhotubhai	С	2167		24.05														

									REDISTRIB	(See UTION AND	Rule 21 & 3		NT					
					Origir	al Plot					L PLOT			Contribution(Increment	Contribution	Addition to (+)	
						VALUE IN	NRUPEES					N RUPEES		+) compen sation(-)	(section 78) Column 10(a)	(Section 79) 50 % of Column	or deduction from (-)	fro
Case No.		Tenure	City/R Survey Number	Number	Area in sq.Mtr.	Without reference to value of Structures in Rs. P.	Inclusive of Structures in Rs.P.	Number	Area in sq.Mtr.	Undevo Without reference to value of Structures in Rs. P.	Inclusive of Structures in Rs. P.	Uev Without reference to value of Structures in Rs. P.	eloped Inclusive of Structures in Rs. P.	(section 80) Column 9(b) minus Column 6(b)	minus Column 9(a)	12	Contribution to be made under other sections in Rs. P.	o the
1	2	3	3(a)	4	5	6(a)	6(b)	7	8	9(a)	9(b)	10(a)	10(b)	11	12	13	14	
5.	Khoyabhai on the land of CTS No.2167 f- Shri Mangabhai Manchhabhai on the land of CTS No.2168 g-Shri Ishwar Lallu Sagar Shri Budhia Lallu Sagar on the land of CTS No.2169 h-Shri Gulab Bhana Shri Mohan Bhana on the land of CTS No.2170 Shri Zinabhai Vallabhram Shri Jayantilal Maganlal	c c c c	2168 2169 2170 2115 To		20.21 21.6 25.65 1235.03 13839.42													
	Shri Dhankorben Chhabildas Shri Nirmalaben Yashwantlal Shri Padmaben Devchandbhai Lapasiwala Shri Jayantilal Chimanlal Lapasiwala Shri Subhas Nandsukhlal		2118		i.e. 1383	9												
281/2	2 (B) Shri Shantilal Lallubhai Gajjar Shri Ratilal Lallubhai Tailor Shri Jashwantlal Lallubhai Metaji	С	2155/P	265/B	209	5434	5434	42	186	1674	1674	2836.5	2836.5	-3760	1162.5	581.25	-	
281/:	3 (C) Shri Chhotubhai Bhanabhai Rathod Shri babubhai Dahyabhai Rathod Smt.Ratanben wf/o Jethabhai Haribhai	С	2155/P	265/C	210	5460	5460	41	186	1674	1674	2836.5	2836.5	-3786	1162.5	581.25	-	
281/4	⁴ (D) Bai Jiviben D/o Mangabhai Naranbhai Bai Manjilaben D/o Ranchhodbhai Mithabhai	С	2162	265/D	225	5850	5850	40	204	1836	1836	3111	3111	-4014	1275	637.5	-	
281/	5 (E) Bai Ramaben D/o Morarbhai Purshottam Bai Revaben D/o Nathubhai Mithabhai	С	2161	265/E	210	5460	5460	39	186	1674	1674	2836.5	2836.5	-3786	1162.5	581.25	-	
282	New Holder :- Surat Municipal Corporation	E	46 & 10 2181 To 2209	266	11377	130835.5	i 130835.5 4000(S) 134835.5	389 361 354	5686 1912 1698 9296	65389 22944 10188 98521	65389 22944 10188 98521		36806 20800.5		24474.5	12237.25	-	
283	Surat Municipal Corporation	E	47 888	267	1037	23332.5	23332.5 1000(S) 24332.5	204	854	18361	18361	24552.5	24552.5	-5971.5	6191.5	3095.75	-	
284/ [.]	1 1.Shri Darbsha Kekhshru Adajania	С	212	59/C/1	762	1 (Nominal)	+1.00 (Nominal)							-1 (NOMINAL)				



						F	INAL TOW		BUTION AND	Rule 21 & VALUATIO	35)		,					
				Origir	nal Plot	N RUPEES			FIN/		N RUPEES		Contribution(+) compen	Increment (section 78)	Contribution (Section 79) 50	Addition to (+) or deduction	Net demand from (+) or by	
					VALUE	N RUPEES	-		Undev	eloped		eloped	sation(-)	Column 10(a)	% of Column	from (-)	owner being	
Case NAME OF OWNER	Tenure	City/R Survey Number	Number	Area in sq.Mtr.	Without reference to value of Structures in Rs. P.	Inclusive of Structures in Rs.P.	Number	Area in sq.Mtr.	Without reference to value of Structures in Rs. P.	Inclusive of Structures in Rs. P.	Without reference to value of Structures in Rs. P.	Inclusive of Structures ir Rs. P.	(section 80) Column 9(b) minus Column 6(b)	minus Column 9(a)	12	Contribution to be made under other sections in Rs. P.		REMARKS
1 2	3	3(a)	4	5	6(a)	6(b)	7	8	9(a)	9(b)	10(a)	10(b)	11	12	13	14	15	16
284/2 Shri Chaturbhai Nagindas Tanawala Shri Indravadan Jayantilal Shri Ishwarlal Vrajlal Shri Maganlal Nichhabhai Nayak Shri Krishanlal Maganlal Jariwala Shri Maganlal alias Manchharam Jamnadas Shri Govindbhai Budhiabhai	С	206	63/A	2680	(Nominal)	1 +1.00 (Nominal)							-1 (NOMINAL)				(Nominal) (Comi This b allowe	e road land nonly owner) eing road d for the whole area of the land aken compensation of Rs.1/-
284/3 Shri Chimanlal Varmalidas Dakoria Shri vasantlal Rangildas Banderia Shri Shantilal Rangildas Banderia Smt.Kamlaben wf/o Bhagwandas Nagindas Shri Bhagwandas Nagindas Kapadia etc.	C	182	72/A	2005	(Nominal)	1 +1.00 (Nominal)							-1 (NOMINAL)				(Nominal) (Comi This b allowe	e road land nonly owner) eing road d for the whole area of the land aken compensation of Rs.1/-
284/4 Shri Ishwarlal Nathubhai Shonliwala Partners of M/s. Rangildas Shivlal Firm Shri Rangildas Shivlal Shri Champaklal Shivlal Shri Gamanlal Shivlal Shri Balvantrai Shivlal Shri Ratilal Shivlal etc.	С	20	124/A	1080	(Nominal)	1 1 1 (Nominal)							-1 (NOMINAL)				(Nominal) (Comi This b allowe	e road land monly owner) eing road d for the whole area of the land aken compensation of Rs.1/-
284/5 Shri Mohanlal Lallubhai Singapuria Shri Kanchanlal Jamnadas Singapuria Shri Bhagwandas Chhaganlal Singapuria	С	4	125/A	1401	(Nominal)	1 1 (Nominal)							-1 (NOMINAL)				(Nominal) (Comi This b allowe	e road land nonly owner) eing road d for the whole area of the land aken compensation of Rs.1/-
284/6 Surat Municipal Corporation	С	1001	178/1	5708	(Nominal)	1 1 (Nominal)							-1 (NOMINAL)				(Nominal) (Com This b	e road land nonly owner) eing road d for the whole area of the land

							FI	INAL TOV	VN PLANNIN	G SCHEME S	M - F URAT NO.6 Rule 21 & 3		KHATODAR	A)					
									REDISTRIB	(See UTION AND \			ΝТ						
					Origin					FINAL	PLOT			Contribution(Increment	Contribution	Addition to (+)	Net demand	
						VALUE IN	RUPEES	_			VALUE IN		lan a d	+) compen sation(-)	(section 78) Column 10(a)	(Section 79) 50 % of Column	or deduction from (-)	from (+) or by owner being	
										Undevel	oped		loped	(section 80)	minus Column	12	Contribution to	the addition of	
Case No.	NAME OF OWNER	Tenure	City/R Survey Number	Number	Area in sq.Mtr.	Without reference to value of Structures in Rs. P.	Inclusive of Structures in Rs.P.	Number	Area in sq.Mtr.	Without reference to value of Structures in Rs. P.	Inclusive of Structures in Rs. P.	Without reference to value of Structures in Rs. P.	Inclusive of Structures in Rs. P.	Čolumn 9(b) minus Column 6(b)	9(a)		be made under other sections in Rs. P.	Columns 11,13,14 in Rs. P.	REMARKS
1	2	3	3(a)	4	5	6(a)	6(b)	7	8	9(a)	9(b)	10(a)	10(b)	11	12	13	14	15	16 nd taken compensation of Rs.1/-
	Shri Penubhai Parsottamdas Shri Natvarlal Penubhai Shri Vasudev Penubhai Shri Chandrakant Penubhai Shri Shivdas Penubhai	с	1080 T0 1088	199/A /1	2005	1 (Nominal)	1 (Nominal)							-1 (NOMINAL)				-1 Pr (Nominal) (C Tr all	ivate road land ommonly owner) is being road owed for the whole area of the land nd taken compensation of Rs.1/-
	Shri Devidas Penubhai Shri Penubhai Parsottamdas Shri Natvarlal Penubhai Shri Vasudev Penubhai Shri Chandrakant Penubhai Shri Shivdas Penubhai Shri Devidas Penubhai	с	1079	199/ A/2	1848	1 (Nominal)	1 (Nominal)							-1 (NOMINAL)				(Nominal) (C Th all	ivate road land ommonly owner) is being road owed for the whole area of the land nd taken compensation of Rs.1/-
	Shri Bhagwandas Bhukhandas Jariwala Shri Lallubhai Chhotubhai Shri Chhotalal Gokaldas Shri Jayvadan Bhagwandas Shri Dalpatram Gulabdas as per resolution for R.S.NO.33/2/P	с	455	203/A	1957	1 (Nominal)	1 (Nominal)							-1 (NOMINAL)				(Nominal) (C Tr all	ivate road land ommonly owner) is being road owed for the whole area of the land nd taken compensation of Rs.1/-
10	Shri Chimanlal Kalidas Shri Vasantlal Balubhai Shri Jakishandas Kalidas Shri Balubhai Kalidas Shri Nanabhai Kalidas Shri Dahyabhai Manchharam Shri Harshadrai Somabhai Shri Somabhai Kanjibhai Bai Laxmiben wd/o Somabhai Kanjibhai	С	1122	213/A	1172	1 (Nominal)	1 (Nominal)							-1 (NOMINAL)				(Nominal) (C Th all	ivate road land ommonly owner) iis being road owed for the whole area of the lan nd taken compensation of Rs.1/-
11	Shri Jerambhai Kalidas Shri Naranbhai Other Rights :- Shri Naranbhai Kalidas Shri Shantilal Kalyandas Shri Somabhai Chhaganlal Shri Jekishandas Chunilal etc,	С	442	228/A	1384	1 (Nominal)	1 (Nominal)							-1 (NOMINAL)				(Nominal) (C Th all	ivate road land ommonly owner) iis being road owed for the whole area of the land d taken compensation of Rs.1/-
12	Bai Fulkorben Wd/o Mohanlal Vallabhram Bunki Shri Bhupatrai Mansukhlal Rashwala Shri Kantilal Sundarlal Shri Bhogilal Narbheram Shri Kanchanlal Gulabbhai Shri Mansukhlal Chunilal Shri Jekishandas Aditram Jariwala Shri Amruitlal Sunderlal Jariwala Smt. Umiyaben Dahyabhai Jariwala etc. according to resolution.	с	429	243/A	2367	1 (Nominal)	1 (Nominal)							-1 (NOMINAL)				(Nominal) (C Th all	ivate road land ommonly owner) is being road owed for the whole area of the land d taken compensation of Rs.1/-

	1	1	1		Origin	nal Plot			REDISTRIB	(See UTION AND	Rule 21 &	35)	-KHATODAR	Contribution(Increment	Contribution	Addition to (+)	Ne
					Ongii	VALUE IN	RUPEES			FINA		N RUPEES		+) compen		(Section 79) 50		from
								-		Undeve		Dev	eloped	sation(-)	Column 10(a) minus Column		from (-)	ov
Case No.	NAME OF OWNER	Tenure	City/R Survey Number	Number	Area in sq.Mtr.	Without reference to value of Structures in Rs. P.	Inclusive of Structures in Rs.P.	Number	Area in sq.Mtr.	Without reference to value of Structures in Rs. P.	Inclusive of Structures in Rs. P.	Without reference to value of Structures in Rs. P.	Inclusive of Structures in Rs. P.	(section 80) Column 9(b) minus Column 6(b)	9(a)		Contribution to be made under other sections in Rs. P.	
1	2	3	3(a)	4	5	6(a)	6(b)	7	8	9(a)	9(b)	10(a)	10(b)	11	12	13	14	-
								2	397	-	-	-	-	-	-	-	-	
								3	229	-	-	-	-	-	-	-	-	
								4	9348	101659.5	101659.5	157747.5	157747.5	+101659.50	56088	28088	i -	+
								12	21225	127350	127350	191025	191025	+127350.00	63675	31837.5	i -	
								31	12402	83713.5					55809			
								52	2260	13560	13560	23730	23730	+13560.00	10170	5085	i -	
								78	138	-	-	-	-	-	-	-	-	
								79	3124	-	-	-	-	-	-	-	-	
								93	3094	-	-	-	-	-	-	-	-	
								96	867	-	-	-	-	-	-	-	-	
								109	8909	46772.25	46772.25	69044.75	69044.75	46772.25	22272.5	11136.25	i -	-
								119	5744	-	-	-	-	-	-	-	-	
								132	4439			46609.5		+26634.00	19975.5	9987.75	j -	·
								145	1906		-	-	-	-	-	-	-	
								146 154	17384 787	166886.4	166886.4	236422.4	236422.4	166886.4	109536	34768		+)
								161	9841	-	-	_	-	-	-	-	-	
								200	907	-	-	-	-	-	-	-	-	
								203	513	-	-	-	-	-	-	-	-	
								212	471	-	-	-	-	-	-	-	-	
								215	802	-	-	-	-	-	-	-	-	
								348	484	-	-	-	-	-	-	-	-	
								349	144	-	-	-	-	-	-	-	-	
								350	3843	-	-	-	-	-	-	-	-	
								357	8431	53747.62	53747.62	91687.12	91687.12	53747.62	37939.5	18969.75	j -	
								368	3792	-	-	-	-	-	-	-	-	
								370	4817	-	-	-	-	-	-	-	-	
								378	6918									+
								382	8160						36720			+
								383 386	2097 969		20445.75	29882.25	29882.25	20445.75	2436.5	4718.25	-	·
								380	969	-	-	-	-	-	-	-	-	
													TOTAL	-3373288.23	9784891.42	4892445.76	-	+1

